JOURNAL. LOWELL !

One Dollar a Year.

Office in Train's Opera House Block.

LOWELL STATE BANK,

[Successor to Bowne, Combs & Striker.]

LOWELL. - MICH.

Transact a General Banking Business.

NUMBER 34.

VOLUME XXVI.

LOWELL, MICHIGAN, WEDNESDAY, FEBRUARY 25, 1891.

t of all in Leavening Power .- U. S. Gov't Report, Aug. 17, 1889.



RAGING RIVERS.

Floods Causing Great Damage Loss of Life.

Ohlo River Continues to Rise, ears of a Flood Are Expressed Other Rivers Are on the Rampage.

<text><text><text><text><text><text><text><text><text><text><text><text><text><text><text><text><text><text><text>

MICHIGAN STATE NEWS. MINERS SLAIN. Killed by an Explor INSURANCE. Nova Scotia Coll

Description<td

The Women's Suffrage Association Elect

At the annual session at Lansing of the Women's Suffrage Association offi-orers were chosen as follows: Presideat, Mrs. Heien R. Jenkis, of Detroit; Recording Secretary, Mrs. Sarah A. C. Plan-mier, of Lansing: Corresponding Secretary, Mrs. Knitha E. Root, of Big CAr; Treasure, Mrs. Emily B. Kelehum, of Grand Rapha. District officers: First district Mrs. H. J. Boutell, of Detroit; Second, D. McAudrew, of Yadianti; Third, Mrs. Marion Wood Upton, of Battle Creek: Pourth Miss Gertrade L. Obb, of Kalam is or; Fifth, Mrs. Eitzabeth Eagle-field, of Grand Rapha; Sixth, Mrs. Sarah E, V. Emery, of Lansieg: Seventh, Mrs. Adele Hartler, of Port Horon: Elizath, Mrs. Mars Pannie M. Fowler, of Mahadae; Touth, Mrs. Mory E, Palmon, of Frankfort.

Health in Michigan

HOME WITHOUT A MOTHER. The room's in disorder, The cat's on the table, wer stand upset, and the i chief to pay; And Johnny is screaming As loud as he's able, nothing goes right when man

what a scree of discomfort and con-

What a scene of discomfort and con-fusion home would be if mamma did not return. If your wife is slowly breaking down, from a combination of demistic cares and femals disorders, make it your first business to restore her health. Dr Pierce's Favorite Pre-scription is without a peer as a remedy for female and debilitated women, and is the only medecine for the class of mal-adius known as female discasse which is sold under a positive quarantee from the manufacturer that it will give satis-fraction, or the money will be refunded. It is a positive cure for the most compli-cated cases of womb troubles.

ASK YOUR FRIENDS ABOUT IT


ASK YOUR FRIENDS ABOUT IT Your distressing cough can be curred. We know it because Kemp's Balsam within the past few years has cured so many coughs and colds in this commu-nity. Its remarkable sale has been won entirely by its genuine merit. Ask some friend who has used it what he thinks of Kemp's Balsam. There is no medicine so pure none so effective. Large bottles 50n, and \$ at all druggests. Sample bottle free.

No beiter remedy for gray hair ha

Collars, THE PULPIT AND THE STAGE. Rev. F. M. Shrout, pastor United Brethern church, Blue Mound, Kan, ays: I feel it my duty to tell what wonders Dr. King's New Discovery has done for me. My lungs were badly dis eased, and my parishiomers thought I could ive only a few weeks. I took five bottles of Dr. King's New Discovery and am sound and well, gaining 26 lbs. in weight. Cuffs, per pair, 4c

and am sound and well, gaining 26 Ds. in weight. Arthur Love, manager Love's Funny Folks Combination, writes: After a thorough trial and convincing evidence I am confident Dr. King's New Dis-covery for Consumption bests 'em all, and cares when everything else fails. The greatest kindness I can do my many friends is to unge them to try it. Free trial bottles at Hunt & Hunter's Drug Store. Regular sizes 50c. and \$1. Reports to the State Board of Health Reports to the State Board of Health by firly observers in different parts of the State for the week ended Febuary 14 indicated that measles increased, and dynentery, membranous eroup, inflam-mation of the brain, cholera morbus, cerebro-spinal meningitis and typhoid fever decreased in area of prevalence. Diphtheria was reported at thirty-two places, scarlet fever at thirty-two places, scarlet fever at thirty-two places, scarlet fever at measles at twenty-nine places.

DON'T FEEL WELL, And yet you are not sick enough to con-suit a doctor, or you refrain from so do ing for fear you will alarm yourself and friends-we will tell you just what you need. It is Hood's Sarsaparilla, which will lift you out of that uncertain, un-comfortable, dangerous condition, into a state of good health, confidence and cheerfulness. You're no idea how po-tent this peculiar medicine is in cases like yours. INTEREST PAID ON TIME DEPOSITS. It is the aim and purpose of the management of this Bank to build up its business by courteous and fair treatment, and to offer to its patrons Loose's RED CLOVER PILE REMEDY, is a positive specific for all forms of the disease. Blind. Bleeding, Itching, Uber-meet and Protrading Piles. - Price 50c. Sold by all duggists. very accommodation consistent with sound banking. WE SOLICIT YOUR BUSINESS. A. J. BOWNE, DANIEL STRIKER, M. C. GRISWOLD, President. Vice President. Cashier, Love, Cherish and Protect is part of the marriage contract. This individual, hanging between HEAVEN AND EARTH. has broken the last article in the above agreement, he has not protected his wife's feet. She suffers every day with cold feet. This could be helped by calling at Robertson & Son's Shoe Store, and STEAM LAUNTRY buying her some Winter Shoes. The are giving special low prices on Ladies Beaver and Felt Shoes, Ladies Felt Slippers, Ladies Arctics, Alaskas, Button Gaiters. LOOK HERE! \$2.00 Beaver Shoes for \$1.50 20 The above is a sample of what our prices are on all STRICTLY WINTER GOODS. ROBERTSON & SON. C. G. Stone & Son's Store. P. S .- These great reductions are on strictly winter goods. L.F. SEVERY. What is more appropriate for a Birthday or wedding present, or for any gift, than a PENINSULAR STOVES 🗱 RANGES, nice piece of Jewelry or Silverware. Young man, a present of an engagement ring or any nice piece of Jewelry will bring joy to the heart of your best girl, or your mother or your sister or some other fellow's sister, Father, just remember the partner of your joys and sorrows, by making her a neat little present of a ring, a gold or silver thimble, a brooch, collar stud, earrings, or anything of that sort and see how much joy it will bring you both Has the - - Mich. boy got a watch? what do you suppose he would like better, just try him on one. Do you know where to buy these things and many others, where the best and most complete line of MEAT MARKET. Watches, Clocks, Jewelry and Silverware ever brought in this town is kept? Ah Yes! Why of course it is at



AND TELEGRAPHY. IN OUR NORMAL DEPARTMENT WE HAVE A THOROUGH TEACHERS COURSE, Scientific, Classical, Music, Civil Engineering, Fine Art

AND ELOCUTION COURSES.



Fred G. Stone,

AGENT.

Leave goods or orders at .


DEALER IN

Tin, Copper and Granite Ware.

CHOICE STOCK.

DON'T FEEL WELL

PILES, PILES, PILES



<text><text><text><text><text><text><text><text><text><text><text><text><text>

and was valued at \$15,000. It is noted as one of the once greatest collections of Sh Charles Enshouts. The Spiral Pring Buggy Company of Grand Rapids has gone to the wall and has filed \$5,000 worth of chattel mort-states and indigestion are gone. It's done mildly and easily, too. You don't have to feel worse before you food and welling at Marquette, and it with the hure old 5 the trouble Sile,00; insurance with damaged. Long

<text><text><text><text><text><text><text><text><text><text><text><text><text><text><text><text><text><text><text><text><text><text><text><text><text> Lyon Block, - Lowell, Mich. Linaa



a of large as is many incomery. We will star there you I to you make from Bifs to S1 the day of losses, from the area with a perimete. Botter with the same of the all of the star star and the same of the same o



tion, Malaria, Liver Compl ts, take remody. SMITH'S

E BEAN Can the SN & LL Size (40 bitle Beans to like botto). THEY AND THE MOAT CONVENTION Sent table for all Ages. Price of clibber size, 25c, per Bottle. KISSING -141-70 PANTOBRAY

We Board and Room our Students for \$2.50 per week. Expenses less here than anywhere else. Address A. E. YEREX, Pres. PISO'S REMEDY FOR CATARRH. Easiest to use. Cheapest. Relief is immediate. a certain. For Gold in the Head it has no equal. Business Men's Association. It is an Ointment, of which a small particle is a to the nostrils. Price, Soc. Sold by Druggists or s mail. Address, E. T. Hattarne, Warren Rick H And Get MORE POWER and use LESS WATER. -HE LEFFEL WATER WHEEL & ENGINE CO. SPRINGFIELD, O., U.S.A. Artes of the FREE JUNN& CO SCIENTIAMERICAN AGENCY

27

100



made by John I

pay stills

the staff, and more as you ; ess, all ages. In any parts can drambferer at her



SOLD BY

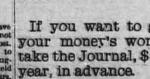
Sold by Druggists everywhere, or sent ty mail in Novelty Plaster Works, Lowell, 31,

BRADFIELDS

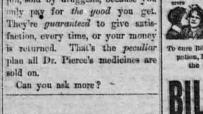
FEMALE

A

Free Atlen's Colden Hair Wash. Freisen Proc Hiesch. Hanma Dura, dri gerfündishalt, Hang dreine Atlge-gerfündishalt, Hang dreining. Atlge-ingerfündishalt, Hang dreining. Atlge-ingerfündishalt, Hang dreining, Atlge-cont, Miller, H. W. Atlant, die Wordt A., Derstell, Sorial et al.



and the solution of the second second



Business Cards.

PHYSICIANS. TOUNG, Physician and Sur Office over Yeiter & Look's store O. C. MCDANNELL, M D., Physician and Surgeon. Office 46 Bridge St. M. C. GREENE M. D., Physician and Sur-RATES FOR ADVERTISING. F. BROOKS, Physician and Sur geon. Office over M. Ruben's store Hours 5 to 10 a. m., 2 to 4 and 7 to 5 p. m



LOWELL JOURNAL CONGRESSIONAL PUBLISHED EVERY WEDNESDAY, AT LOWELL, KENT CO., MICH. House Briefly Told CHARLES QUICK. Daily Record of the Imp

Subscription \$1.00 a Year.

ocal business items 5 cents per line each in

Legal adverti

encounts at statute prices

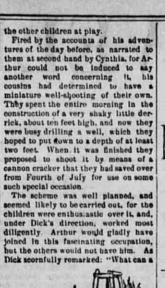
ares Considered and Passed by the Nation's Law-Makers at Washington.

WASHINGTON, Feb. 17.-In the Ser erday credentials of Senator Jones (a), Mitchell (Ore.) and Vilas

<text><text><text><text><text><text><text><text><text><text><text><text><text><text><text><text><text><text><text><text><text><text><text>



LOWELL JOURNAL: WEDNENDAY FEBRUARY 25, 1891





<text><text><text><text><text><text><text><text><text><text><text><text><text><text><text><text><text><text><text><text><text><text><text><text><text>

EMBROIDERIES.

EMBROIDERIES,

is the Time to Buy!

A Large and Varied Stock

-TO SELECT FROM.-

NEW FLOUNCINGS

BLACK AND WHITE,

____IN____

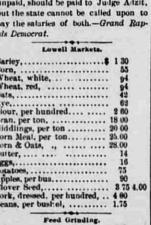
-ALSO A-COMPLETE LINE OF

Practical Plumbing,

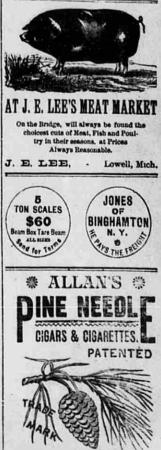




LOWELL JOURNAL: WEDNESDAY, FEBRUARY 25, 1891.







The Use Of

Harsh, draaile purgatives to relieve costive-ness is a dangcrous practice, and more liable to fasten the disease on the patient than to cursit. What is needed in a medicine biat, in effectually opining the bowls, corrects the costive habit and establishes a natural daily action. Such an aperient is found in

Aver's Pills,

which, while therough in action, strengthen as well as stimulate the howels and exefstory organs. " For eight years I was afflicted with con-tination, which at last became so bad that

stipation, which as last became so bad that the doctors could do no more for ms. Then I began to take Ayer's Pills, and soon the bereis became regular and natural in their movements. I am now in scienciata beath." -Wm H, Delaucest, Dorsei, Out. "When I feel the need of a cathartic, I take Ayer's Pills, and find them to be more

Effective

than any other pill I ever took."--Mrs B & Grubb, Burwellville, Ya. "For years 1 have been subject to consti-hation and nervous beadaches, caused by de-mendica. I have been subject to consti-have been exerving the subject to the Arger's Pills are the best. They have never have a subject to use of these Pills, that have been the case with any other medican bar have bried."--H. S. Sledge, Weimar, Ter. --

Ayer's Pills, PREPARED BY

Dr. J. C. AYER & CO., Lowell, Mass.

USE DR. CRAIG'S ORIGINAL KIDNEY AND LIVER CURE

Crown Plasters and Pills. They are the only Safe Remedles to use for those afflicted with fleights Disease, Liver Com-plaint and Urinary Affections. Only these pre-pared in the DRY FORM are the original and the only Kidney and Liver Cure that will restore you to perfect health.

ALL LADIES CHR C. B. R. A.

THE CRAIG MEDICINE CO., PASSIAC, N. J.

150 DOSTS ONE DOLLAR.

So I by Yeiter & Look and Clark & Winegar



PECIFIC

ter, Hind or bleeding https://www.commonscience.com/ https://w

Debility Seminal Weak Involuntary Discharges. 1.80 ness, or five/outing Discharges. 1.0 re Mouth, Canker inary Weskgness, Wetting Bed and Performs. Network Scam granges of the Heart, Pellitation 1. Heavy, Spann, 24, Viter Datos 1. Batheria, Uncernaed Scree Threat Pathleria, Uncernaed Scree Threat

by Druggians, or sent postpaid on receipt os. Dn. Ruminnary' Mastal, 044 pages bound in cloth and gold, malled from phreeps' MedicineCo. in Fulton H. S.Y.

HUMPHREYS' JIO JAZEH HOTIW CURES PILLES.

MPHREYS' VETERINARY SPECIFICS.-Used by all owners of Horse and Cat-A Complimentary copy of Dr. Humphreys' ry Manual (500 pages) on treatment and orientic Animals-Horses, Cattle, Sheep,

Ada Items. Mrs John Withey has been visiting r daughter at Battle Creek for several davs. Fred Wallace and wife have gone to Aromoter wind mill. Burlington, Iowa, where they intend to make their future home. George Washburn was at Sporta see ral days last week. The P. of L gave a sugar social last Vednesday evening. Hi Clark is very sick with solatic leumatism Mrs R. Clark entertained the Ladies id Society last Thursday afternoon. E. Wright has been very sick for the ast two weeks. Misses Lizzie and Nettle Nairaco have been at Keene several days visiting their sister, Mrs Marvin Raymond. Old papers 35 cents per 100, at this The Mikado Ctub will Live a "Hard imes" masquerade at Anderson's hall, Friday evening, Feb. 27. Will Clark and Geo. Shaw, of Clarksrille, were arrested Wednesday of this week and brought to Saranac, where they were arraigned on the charge of unning a lottery. The complaint was nade by Wm. Crites, of this villiage.

NEIGHBORHOOD NOTES.

The lottery was for a horse and a smok-ing set. The case was adjourned until the 25th and the respondents were recased on their own recognizance Unless reports are greatly at variance with the truth. there is a great necessity or a truant officer in Saranac. There are a few lads that are running the streets and abusing smaller boys that are going to school, who should be promptly attended to. If they are not looked after it is only a question of time when their services will be in demand at the House of Correction or the Reform School. David H. English, of South Boston, as been granted a pension. Married, in Saranac, Feb. 15th, by Rev. J. A. S. Worden, Mr Randall Tay-for and Miss Addie Thomas, both of ranac.-Local.

Look at the label on your paper and if ou owe, please call and pay up. Morse Lase Sipples.

S. P. Curtiss and Geo. Parrott are oth in quite poor health. The revival meetings at the Gern M. E. church closed Sunday night, the house was packed. Rov. Steffe will begin extra meetings at Bowne Center church next Tuesday evening. Geo. Morse's horse got into trouble one evening last week at the church, and sadly demoralized Omer Scott's arriage, and also broke the buggy he as hitched to. Walter Blakeslee sits straighter and and all other good things too numerous rives faster than ever, reason why,

they have got a boy nearly two weeks ld. Correct, set him a good example rom the start. Lowell Dist. Council will meet a

South Boston Grange Hall Saturday, March 7th. We hope all interested in ood farming, will turn out and take art in the institute work of this session Mrs W. Johnson and daughters Lucy nd Nellie started Feb. 16th for a visit a Iowa. W. is batching it, and says he feels compepent to give the women lots of pointers about how to keep house. Blue birds and robins are rushing the eason a little. We saw fourteen robins in on one flock Ech 18th

Wisner-Bros. have put in a new set of Feed Rolls and are now prepared to do gending for all who come. Alton Atoms.

North Alte considered ugly. Mr McCarthy was 72 years old, came to this country when a lad of 16 years, with his mother and an This weather ought to suit some s we are having all kinds of it. older brother, who is now 84 years old. Last week was rather a poor one for and is well and hearty. Mr M. was one the meetings on account of the storm. of the old pioneers, he being the found-John Chatterdon is soon to put up au er of this townsnip, the first white set tler here and located on the farm where Steve Gale and Jennie Chatterdon athe died. He was one of the founders of tended the dance at Freeport on Friday last.

Grand Rapids Monday by the sickness Mrs A. Yerkes is still improvin of a friend. She is able to be dressed now and sits up

Frank McGlocklin, of Lowell, is mov ing on Cornelius Krum's farm and will work the same this season.

Frank Fox, Feb. 37th. Cordial invita-tion to all.
Frank Fox, Feb. 37th. Cordial invita-tion to all.
There was a very pleasant "Mother Goose" party at Mrs W. L. Merrimans last Thursday, that being her forty-seventh birthday. About twenty ladies (with their lunch baskets) met by invi-tation of Mrs O. O. Adams at Mrs M's home to commemorate the occasion. It was a perfect surplie to Mrs M., she not thuking of such a thing until the ladies drove in the yard. After a short social visit, an excellent dinner of chicken ple and all other good things too numerous
A Species of Robbery Quite Trevalent at the Notional Capital.
A Species of Robbery Quite Trevalent at the Notional Capital.
Yes, this is a good season of the year for chicken theines," echoed De-tective Block the other day, when a dout that class of criminals. "But," he added, "there haven't been so many used to be. Reports of that particular sort of stealing are fow and far be-or four jobs are done in as many uights, and then nothing is heard from the just the time of the year for them to operate, but this year there seems to be to mention was prepared and just be-fore serving, Mrs Nelson Collar, in behalf

ESPIONAGE IN FRANCE. The Spy System as Obs rved by a Visitor in Paris.

A City Which Swarms with Police and Their Emisseries Who Are Constant-ly Watching and Dogging the Foot-steps of Foreigners and Strangers.

indicit the dance at Preport on Fridat, the Each of the town. Here has been that Mandre, of La Barge, was in Bac Calobin charmed here, nor that here has been the dance at the information of the town. Here has been the only of the bound here has been the only of the bound. Here has been the only of the bound here has been the bound here has been the only of the bound here has been the has been has been the has been the has been th

Miss Mary McMahon, of Lowell, close ed her winter term of school in Dist. No. 12, the 16th. SKILLFUL CHICKEN STEALING.

The W. C. T. U. will meet with Mrs A Species of Robbery Quite Prevalent at Frank Fox, Feb. 97th. Cordial invita-

eyes, who glances now and again at our friend in such a way as to make the lat-ter think: "I wonder where I've seen that man before?" He never has seen that man before?" He never has seen him before, but it dream't enter his head for a moment to samplet the man of be-ing what he really is—a police spy. The play over, there is just time for half an hour's stoll under the horse-chestnuts in the Jardin de Paris. Here mine-tentas of the attendants are either review or many indeed, be nine-tentas of the attendants are either spices or scamps; or may, indeed, be both at once, for French police authorities are not very squeamish in choosing their instruments, and seem to have a sort of preference for scounoperate, but this year there seems to be a searcity of such thieves or else chick-ens are not so plentiful. Those who are called chicken thieves do not condrels over others.

exhibition in the-same building. Tay-lor's engine, while not as small as that made by the Waterbury mechanic, is a wonder that will be better appreciated when the reader is informed that it would take 146 such engines to weigh one ounce avoirdupois.

Japan's Father Damien. There is now a Father Damien in Japan. He is a French priest, says the London Daily News, named Testevuide,

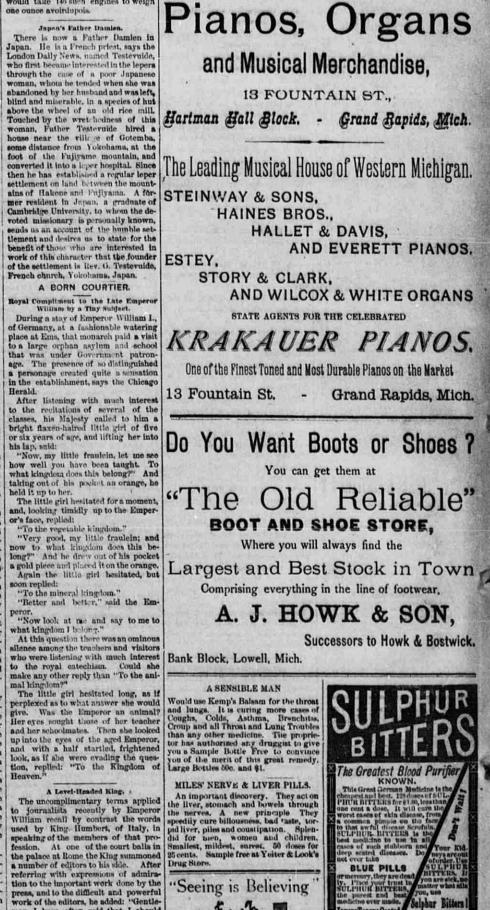
for the most part, are not simple spies and nothing more. They have a trade or occupation of their own, to which they seem wholly and solely devoted, while yet assiduously pursuing sub rosa their spying. The unsurporting stranger in Paris has dinner at his hotel served by a waiter who, as a matter of course, is in the pay of the police, and will subse-quently report to them what conversa-tion he overhears during the meal. He then sallies forth, primed with a glass or two of fine charapagne, for an even-inger a sumscience to the parts of the true Parisian of the pay of the police, and will subse-tion he overhears during the meal. He then sallies forth, primed with a glass or two of fine charapagne, for an even-inger a sumscience to the the parise the pays of the police and placed it on the orange. Again the little girl hesitated, but soon replied: soon replied:

then salies forth, primed with a glass-or two of fine charapagne, for an even-ing's amusement of the true Parisian sort. First, he repairs to one of the brilliant boulevard play-houses. A few stalls away from him sits a gentlemanly-looking man, with steady, observant "To the mineral kingdom." "Better and better," said the Em "Now look at me and say to me to

"Now look at me and say to me to what kingdom J belong." At this question there was an ominous silence among the teachers and visitors who were listening with much interest to the royal catechism. Could she make any other reply than "To the ani-mak binedom?" mal hingdom?

The little girl hesitated long, as if perplexed as to what answer she would

of the company, presented Mr M. with a large pleture, in a lovely frame of white and gilt, of Miss Frances E. Wi-lard, the great tempranee worker, and Mrs G. W. Crosby gave her a beautiful bead rest. Mrs M., in her own easy and pleasant way, thanked her friends for their kind remembrance of her. Dip-ner was then served, after which the declining day reminded the company that the best of friends must part. Each went home thinking the day all too short. MABE. New Toosen. The funeral services of Mr Morrer (atter of Edwin Morse), were held atthe to have a seried of preference for scorm-dress or others. Their theory runs are informed. The thermelves to robbing chickes, and that the series of mainlind. The uncomplimentary terms applied to journalists recountly by Empeorer to the the stange the thermelves of that pro-ters of mainlind. "How do they manage to rob a home neage to rough to rouse the owner of the fowls" the report inginged. The funeral services of Mr Morrer (atter of Edwin Morse), were held at the trange to solve the owned and that I should were kine function at the best of friends must part. (atter of Edwin Morse), were held at the trange to isok, which they dampen and run the was buried in the Sou h Boston Cemstery. Mrs James Tallent is quite sick, weight the forwise with the predimed as the function of the function at the best of the function at the there with the greating chickes and the there with the stange the fowls with, and it acts like there with the best of the function of the there with the stange and the there with the stange the fowls with, and it acts like to the there with the stange the fowls with, and it acts like the many the there is the pro-terming frances and the French. Nather the premises with them, even if their heads have to be taken off. The thieres or those who thoroughly understand the was buried in the Sou h Boston Cemstery. Mrs James Tallent is quite sick, which they dampen and run the there there with an and the there with Their theory runs



Geo. D. Herrick & Co.,

The Invalid's Fri 63

LOWELL JOURNAL: WEDNESDAY, FEBRUARY 25, 1891

Hogs and Poultry - Sent free, Mynacorn Co., 109 Fulton St., N. Y.



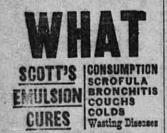
forepart of the week. **EI.Y'S CREAM BALM**

Cleanses the Nasal Passages. Al-lays Inflamation, Heals the Sores, Restores the Senses of Taste, Smell and Hearing.

A particle is applied into each nexirily and is agreenble. Price Sec. at Druggiats or by mail. ELY BROTHERS, 56 Warner St., New York.







Wonderful Flesh Producer. Many have gained one pound

per day by its use. Scott's Emulsion is not a secret remedy. It contains the stimulatremedy. It contains the stimulat-ing properties of the Hypophos-phites and pure Norwegian Cod Liver Oil, the potency of both being largely increased. It is used by Physicians all over the world. PALATABLE AS MILK.

Sold by all Druggists, SOOTT & BOWNE, Chemists, N.Y.

Miss Bookey, from Cannonsburg eacher of the Mason school in Grattan, are informed. usited Mrs D. A. Church over Sunday. Rev. J. W. Arney was welcomed by Geo. H. Godfrey attended the Repub

can Convention at Grand Rapids Inst Thursday Wm. Runnels has bought H. D. Week's farm north of "Mud Lake", for

good report. Mrs Jesse Frost has had quite a sick spell with heart trouble.

top of the ground all muddy!

E. Rung's mill.

oint.

Mrs C. Porter was called to Gran'l Rapids last Tuesday, to attend the funeral of her brother, Byron Morrison.

he has a sister that is dangerously sick Matie Christman was quite sick the

company.

E. Ring has got a big job of picket will be held at South Boston Hall on Saturday, March 7, '91. Everybody in sawing at Grattan Center. This morning, Tuesday, the wind is m e south west with the thermometor vited in the p.-m.

at 45 above zero and cloudy with the The ex-members of the gallant old 21st Mich. Vol. Inft'y who are readers of the JOURNAL, will be glad to know Rumor says that Taomas Condon rabout buying Geo. F. White's farm. that their old comrade, L. L. Church, late of Co. "H" of the above named Reg't is a member of the Legislature, A. M. Andrews and S. D. Godfrey are utting in quite a lot of picket logs, at and has the appearance of attending to

his duties at Lansing as strictly as he did for Uucle Sam during the service of Hard and Soft wood logs wanted The undersigned will pay the highest market price for all kinds of hard and his Reg't. If we are not mistaken he was with the Reg't. every day. Who could have a better record ? soft wood logs, and will also do custom sawing at prices to suit the times.

The snow and ice has been used to KING, QUICK & KING. advantage in different ways since it

Freepart. Wesley Fox is now afflicted with a Mr John Ferry has contracted to deery sore foot. While filing a saw in liver all the square timber purchased in this locality by Mr Morris, at Clarksis mill Saturday, the bolt which held it in place came out and the saw fell, one ville depot. of the tooth penetrating his big toe at the The school in the N. B. District,

taught by Miss Alice Layer, who has taught it several terms, closes this week. Aaron Barrett, of Campbell, was ex ibiting a live badger on the streets last We learned by only spending about

 Inibiting a live badger on the streets last
 We learned by only spending alsout
 all fours, with sepcated prostrations

 Thursday afternoon, which he caught in a trap. It was quite a curiosity to those who never saw one before.
 Daniel Striker and wife, of Hastings, enjoyed the bracing country air last
 We learned by only spending alsout
 all fours, with sepcated prostrations

 Daniel Striker and wife, of Hastings, enjoyed the bracing country air last
 Parsell Pottes.
 nutured American girl, such as, for functional one kind of a mill which grinds slow.
 nutured American girl, such as, for functional one kind of a mill which grinds slow.

 Parsell Pottes.
 Parsell Pottes.

 This community was never so shock-the fair function of the first time far as Freepost, left their team and took the 750 a. m. train for Lowell and enjoyed the day visiting M. C. Griswold and wife, of the Lowell State Bank tilled by a bail. The particulars are as follows: Mr McGarthy went to feed the base were should and enjoyed in the wenning.
 not alone of civilized decency. Anybody who has lived among the Japanese, as I there particulars are as follows: Mr McGarthy went to feed the new York Theme error

 Various rumors are affoat in regard to
 returning as soon as the family thought
 how works a more tourist under

 Friday morning by taking a trip across the country to Lowell. They drows as far as Preepost, left their team and took to far as a stast Wednesiay night, when word was received that Mr Dennia McCarthy, a highly responded farmer cuitane, was the far and vife, of the Lowell State Bank. They returned in the evening.
Warous rumors are affaat in regard to the L& H. E'y., the most important being that the road will be extended north to Belding and south to B state Bank. They returned as settered and it is now expected that something will be done to complete the ins.
Ches. McOasty and Frank King eff. Lowell Strate Bank and carried him on his head from sone into feater to thating Dr. Sayles and family, and the latter on business with Cool & Courtis.
These McCarthy was not being in the overally all the former visiting Dr. Sayles and family, and the latter on the mass math carried mimon his head from some into the ruli, the particular set as not to flow the tracks showing be have been present to many the again to a solution of divisiting documents and understanding their to make a south of the something will be done to complete the ins.
Ches. McOasty and Frank King eff. Lowell State of the body was not bruised, showing brand farmity, and the latter on business with a farther in a half atting the former visiting Dr. Sayles and farthy, and the latter on business with a knot on the ruli. The anilmal was not the rule at main mathematic the run to the rule. The anilmal was not the rule at an other state on the rule in the one in the rule at the run the rule. The anilmal was not the runt, the main mathematic the mathematic at the runt in the rule. The anilmal was not the runt in the runt mathematic to the most curies of the context of the carlies and runt the rule. The main mathematic the runt was the rule at the runt mathematic to the state of the runt of the runt was not the runt was the rule the runt was the rule the

matches, which they dampen and rub against their hand so that the fumes of lphur that arise get into the lungs of many friends at the church, on Sunday, many friends at the church, on Sunday, after two weeks absence while holding revival meetings in Woodland, from whatever. Then the laurglar stretches whatever. Then the burglar stretches in his arm and collects his fowls one by "Everybody," snid the detective, Wean't steal chickens. There seems to be arm and society. which he makes, as welt as others, a

A goodly number of the friends (although there would have been more had the weather been pleasant) of Mr and Mrs Geo. Walker and Miss Marjon Williams, gave them a surprise last Wednesday night. A valuable chair was presented the former and some of the root of all evil (viz. money) the lat-ter, by Geo. Thuriby, in behalf of the

The next meeting of the L. D. Council

Like the Chinese, and in fact every other Asiatic race, the Japanese enter-tain no respect for women, when they is a creatures of inferior intelli-gence, resembling brutes in being, without a soul. Thus it is almost fin-possible to bring any untraveled Jap-nese to comprehend the deference which the men of civilized nations pay to women. The latter, in his cyes, aro solely fitted to not as the servants-may, reven as the slaves-of the stronger sex. Seldom, if ever, is the wife permitted to sit at table with her husband, no matter how high her rank may be, and when ammer as the domestics, namely, on all fours, with sepeciated portariling in the direction of tanging a young and delicately nutured American girl, such as, for fu-nations, the fair Quakerses of Philadel

and brain, and a working evaporator called his skin, all of which must be at work whether he will or not. The heart is expending over his body day by day one hundred and twenty-two foot-tons of work. He will go on lifting so many millions of tons in so many years: If he meet with no accident, the time If our friend be fond of sport he will soon be finding his way to the race-course near the capital and into the baccarat clubs with which Paris abounds, and here he will be hourly in If he meet with no accident, the time will come when his last stroke will be finished and he will die.

BEWARE OF OINTMENTS FOR CA-TARRH THAT CONTAIN MER-CURY, as mercury will surely destroy the sense of smell and completely derange the whole system when entering it through the nuccus surfaces. Such articles should never he used except on pre-scriptions from reputable physicians, as

"Everybody," said the detective, to an a construction of the some peculiar qualifications necessary to make a man au expert at the and society."
A "HARD-UP" MILLIONAIRE.
A matage of the Hardships of Wealthy Men.
A "HARD-UP" MILLIONAIRE.
A matage of the Hardships of Wealthy Men.
A matage of the Hardships of Wealthy Men.
Can a millionaire be "hard up?" I here supposed that such a thing was possible. Then he failws mather the means of smell and completely derauge the Work Star means of smell and completely derauge the Work Star means of smell and completely derauge the Work Star means of the failed and the matket before they are cold.
"Many a night on my tour through the telty I have smelled smoke from this charitable works. He carried a large valise, and when stopping to chai and well known for his charitable much and well known for his charitable works. He carried a large valise, and when stopping to chai and well known for the stores."
WOMEN IN JAPAN.
Will the P Indelphia Quakeress flocater the folice of a big trust company in the street, and added that the bag ontained a lot of crilinoad and other the treatment Here Described 7
Ilike the Chinese, and in fact every of the fact is, "added he, "i are to berrow some money. You see," the duminese, and in fact every on the duck is, "added he, "i are to berrow some money. You see," the mathere and weak static race, the Japanese enter of the mathere is a work was mere work of the was only going main the streets mod added that the bag ontained a lot of crilinoad and othere the unany of the duck is work of the was only going main the stree

17. Dr Drummond's Light.ing Remedy for Rheumatism is put up in large bittles, and the price is five dollars a bottle. It cures every time. All the obsep rem-edies put together are not worth one bottle of Dr Drummond's Lightning Remedy, and any sufferer will bear wit-ness to that fact, any druggist who has sold it is ready and willing to offer evi-dence. One bottle will ours any or-dinary case, and the money will be re-turned if it fails. Sent to any address prepaid on receipt of price. Drummond Mameine Co., 48 50 Maiden Lane, New York. Agents wanted ork. Agents wanted You will find old papers at this office for 35 cents a hundred.

and disadvantages of wealth.

Screeping and the transformed and the transfor AN ENGINE ON A GOLD PIECE running sores, swellings in the m goitre, humor in the eyes, causing or total biindness yield to the po effects of this medicine.

The Worst Type. "My son was allieted with the worst sy of scrohus, and on the recommendation my druggist i gave him Hood's Barsapart Today he is sound and well, notwithstand it was said there was not enough medic to Thirds the Smeth - and the second In Tilinois to effect a cure." J. CHRISTIAN Illipolis, Ill.





life, it has save Try a Bottle To-day!

Send 3 2-cent stamps to A. P. Ordway & Co

FARCO'S

FARGO'S \$2.50 Galf Shoe

Box Tip" Sci

SOX TIP.D



afely by express, that P CO., 49 Park Flace, New York. facturers, and sole Onners (Bickarler Patent The Jacoust Yours) Fore () is Work.



will testy

FARCO'S No more **\$2.50** LADIES' BON of this! Dongoia or Goal, Button, Opera, or Comin ES BOOL OP HAME IS ON THE BOTTOM OF EVEN the your dealer for Farge's Shoes. If it is Usens send to us and we will fur thin you ight of price. Been postal for discriptive C. H. FARGO & CO., Chi', "It SOLD IN LOWELL BY A.J. Howk & Son





MICH. FIFTY DOSES 28 CENTS.

make all their shoes with in olds of beel lined with publics. This climate the dash and provedly the "ADHESIL'S COUNTERS." AT RETAIL BY A. J. HOWK & SON, DEALERS IN BOOTS and SHOES LOWELL,



SUPPLEMENT TO

THE LOWELL JOURNAL.

SALE OF STATE TAX

+ UDITOR GENERAL'S OF Lansing, Mich., Decem

Lansing, Mich., Decemb Notice is hereby given that certain le in the county of Kent bid off to t taxes of 1857 and previous years, and statements which will hereafter be forw office of the Treasurer of said county, w public auction, by said Treasurer at the on the first Monday of May next, at t place designated for the annual tax sale viously redeemed or canceled according Said statements contain a full descrip parcel of said lands, and may be seen o at the office of the County Treasurer a received by him. The lands struck off to the State for T or other years, at the tax sales in May offered subject to the right of redempti-by law. HENRY H

HENRY

ANNUAL TAX SALE

STATE OF MICHIGAN

To the Circuit Court for the County of

STATE OF MICHIGAN. To the Circuit Court for the County of H Cry: The potition of Henry H. Aplin, Andit Sist of lands hereinafter set forth "Schedule A," contains a description in said county of Kent upon which assessed for the years mentioned therein with the total annount of such taxes, computed thereon to the time fixed for lots of lands. "Tour petitioner further shows to the O hads were returned to the Auditor Gen guest for non-payment of said taxes for the set of the grant delinquest made prior to the first day of July, 1880. "Tour petitioner further shows and a taxes, interest, collection fee, costs of and taxes, interest, collection fee, costs of and there appenses of sale, and the legal fee respectively, and described in said set "Tour petitioner further shows that to respectively and described in said set "Tour petitioner further shows that to first described lands have remain more than one year from the first day after their return to the Auditor Genera taxes on taxing been paid, and the said more than one year from the first day of sale, as computed and excerbed in said set. "Tour petitioner further shows that to foolection fee, cost of advertising, and of sain the several amounts of the solution of the several amounts of the solution against each parcel of said the sain the several parcels of land counts and in addition thereto of the amount of sain the several parcels of land counts and in addition therein of the against is sond in addition therein of the addition the solution fee, cost of advertising, and the sain of the several amounts of the solution fee, cost of advertising and year against described of the addition the solution devendes of land days be again the several parcels of land counts and in addition therein of the addition the solution devendes of add may be amounts due therein and excended and severe solution for the said remain and the said teel solution the section and excended in a sain the several parcels of land may be again the several parcels of land may be anounts due there sa

Auc SCHEDULE A. 1887. Town 9 North, of Range 9 W

	Town 9 North, of Range 9 West.	Town 10 North, of Range 10 West.	sec 1, thence s 8 rods, w 4 rods, n 8 rods, e to place of	ne¼ of ne¼1 40 3 30 86 13 1 00 5 29 ne¼ of nw¼12 40 3 30 86 13 1 00 5 29	A. Campau's Plat, Franck's Subdivision. lot 3 1 24 55 6 38 98 1 00 32 91
	Section. Acres. 100ths. Am't of Taxes. Interest foe. Chargee Total.	e % of nefi % 1 91 30 17 52 4 55 70 1 00 23 77 n wfi % of ne	beginning, 1 20 81 21 03 100 2 05 Com 255% ft w of where the w margin of the G. R. and I. R. R. crosses the e and w 2 line, thence w 4 rods, a 15 rods at most beginning.	nex of n w x 12 40 3 30 86 13 100 5 29 nex of sex 14 40 4 06 1 06 16 100 6 28	A. Campau's Plat, Gilbert's Subdivision, Lot 8.
	Sectic Acres 100thart Taxes Fee. Collecy Fee. Total	1 %	I. R. R. crosses the e and w & line, thence w 4 rods, s 15 rods, e 4 rods, n to place of beginning.	sw % of se %14 40 8 13 2 11 33 1 00 11 57 Town 10 North. of Range 12 West.	10t 18
	22 4 3 4 4 5 18 \$0 55 \$1 00 \$20 37	sek of 1 160 45 52 11 83 1 82 1 00 60 17	s 15 rods, e 4 rods, n to place of beginning, 1 243 63 10 100 4 16 n e % of n e %6 40 4 38 1 15 18 100 6 71		n % of lot 20
	Town 9 North, of Range 11 West.	nwkofnek. 7 40 4 38 1 13 18 1 00 6 69	w% of ne % 6 80 5 93 1 54 24 1 00 8 70	swid of ne 1.4 40 8 79 98 15 1 00 5 92	lot 4 16 37 4 25 65 1 00 22 27
				s % of ne % of se%4 20 379 98 15 100 592	100 14 10 90 2 83 44 1 00 15 17
	w fi ¼: 5 37 2 43 92 10 1 00 4 45	W % of n e % of n w % leas 5 acres off e side,	se k of nw k 6 40 4 70 1 23 19 1 00 7 12 nw k of sw k 6 40 4 42 1 16 18 1 00 6 76	n % of n w % 6 45 75 3 47 90 14 100 551	A. Campan Plat, Perkin's Sub. of Lot 1. lot 1 24 55 6 38 98 1 00 32 91
	. Town & North, of Range 12 West.			W > 01 1 W > 0 00 10 0 40 1 00 21 1 00 7 78	Carpenter's Subdivision.
	% of n w % 12 19 25 12 37 4 70 49 1 00 18 55	n % of n e %12 80 28 02 7 28 1 12 1 00 37 42 se % of n e %12 40 14 01 3 65 56 1 00 19 22	e % of sw % 6 80 553 144 22 100 8 19 se % of n w % 10 40 6 04 158 24 100 8 88	school house >	lot 12 7 95 2 07 32 1 00 11 34
	CITY OF GRAND RAPIDS.	w % of a e %	e % of n w % of n w %	site on n e cor) 9 159 39 54 10 27 1 58 1 00 52 39	Caulfield's Addition.
	John Canfield Addition.		n % of ne ¥ of	swid of nek10 40 848 91 14 100 558	lot 109
	lot 6 4 14 1 57 17 1 00 6 88 lot 7 4 14 1 57 17 1 00 6 88	Com 10 rods n and 4 rods east of the center of sec 18 running n 8 rods, e 8 rods, s 8 rods, w 8 rods to begin- ning. 18 91 23 04 1 00 2 18	n w ¥	nwkofnwk10 40 6 33 1 65 25 1 00 9 23	lot 2 2 4 10 1 07 16 1 00 6 33
	lot 8 4 14 1 57 17 1 00 6 88 lot 11 4 14 1 57 17 1 00 6 88	ning. 18 91 23 04 1 00 2 18 Com 26 rods e and 10 rods n of the center of sec 18,		swid of se id. 10 40 348 91 14 100 553	Colt and Co.'s Addition.
	lot 12 4 14 1 57 17 1 00 6 88	thence n 8 rods, e 4 rods, s 8 rods, w 4 rods to begin- ning. 18 92 23 04 1 00 2 19	Com at secor of n e ¥, thence n 10 rods, w 16 rods, s 10 rods, thence e to place of beginning.	18 % of ne %	w 25 ft of lot 20 3 27 31 7 10 1 09 1 00 36 50
	lot 32 4 14 1 57 17 1 00 6 88 lot 87 2 75 1 05 11 1 00 4 91	Com 8 rods w of the R. R. line on e and w 1 line of	28 27 07 01 1 00 1 35		Coit and Curtis' Partition Plat.
- 1	1888.	Com 8 rods w of the R. R. line on e and w 1/2 line of sec 18 of the s w 1/2 of n e 1/2, thence w 4 rods, n 10 rods, e 4 rods, s 10 rods to beginning.	Com 10 rods s of n e cor of s e ¼, thence w 10 rods, s 40 rods, e 10 rods, thence n to place of beginning.	e½ of ne½12 80 5 76 1 50 23 1 00 8 49 sw½ of ne¼12 40 2 87 74 11 1 00 4 72	Part of lot 97, beginning at a point where n line of Leonard st intersects e line of D., G. H. and M. R. R.
	Town 5 North, of Range 9 West.	18 91 23 04 1 00 2 18	rods, e 10 rods, thence n to place of beginning, 28 2 50 1 09 28 04 1 00 2 41 s w ½ of n e ½29 40 2 68 71 11 1 00 4 50	1 4 6 6 6 7 12 100 11 21 2 301 46 1 00 15 96	grounds, thence e along Leonard st 198 ft, thence n 115 ft, thence w 60 ft, thence s 31 ft, thence w 140 ft
	grist mill lot	Com 13 rods w of R. R. line on e and w line sec 18, thence running in a southerly direction 113 ft, w 40	Ne % of s w % less 13 rods n and s by 16 rods e and w	nek of nwk.13 40 2 30 59 09 1 00 3 98	to Plainfield ave, thence s w along said ave 45 ft, thence s e to place of beginning,
	Town 6 North, of Range 9 West.	ft, n 113 ft, e 40 ft to beginning, 18 79 20 03 1 00 2 02	off n e cor, 29 38 71 2 30 59 09 1 00 3 98	swik of nwik 13 40 1 90 49 08 1 00 3 47	69 78 18 15 2 79 1 00 91 72
	Set less 50 acres, being 67 rods e and w, and 119 rds	18 79 20 03 1 00 2 02 A piece of land com 9 rods e of a point opposite e k line of sec 18, where R. R. crosses said line, running	sw ½ of se ½	nw% of sw%_13 40 190 49 08 100 347	Converse's Replatted Addition.
	com at s e cor of sec, n 130 rds, w 10 rods, s 19 rds, w	n on R. R. line 35 rods, w 149 ft, s 35 rods, e 149 ft to	Manue 10 Manth of Design 11 TF.	sw % of sw % 13 40 1 90 49 08 1 00 3 47 se % of	n 35 ft lot 10
	acres off s side lying between Rolf's and Husteel's	R. R. line, 18 1 60 42 06 1 00 3 08 Com at a point where R R line crosses 1 line e and w	w % of s w % 2 80 11 51 2 99 46 1 00 15 96	n w % of	lot 5
	land. 8 38 10 10 2 64 40 1 00 14 14	of sec 18, on w side of said R R, running w 125 ft, s 16 rods, e 10 rods to R R line, n to beginning.	se % of sw fl %. 2 32 11 72 3 05 47 1 00 16 24 e % of sw % 16 80 10 86 2 83 43 1 00 15 12		101 8
	Town 7 North Bange 9 West	B. R. line, 18 160 42 06 100 308 Com at a point where R B line crosses ¼ line e and w of sec 18, on w side of said R R, running w 125 ft, s 16 rods, e 10 rods to R B line, n to beginning. 18 321 84 15 100 5 18 Com 10 rods w of the R B Line on e and w line of sec 18 s adde of s w 4 of n w 4/ running w 5 rods, n 10	e % of s w %	1 nex of nex	Corbitt's Subdivision. n % of lot 18
	LIBIN DOUNDED I DY INCHWAY, E DY FIRITS SAVIE & IRIN.	In a blas of a man and a standard in a standard a so	0 % ULL # A 00 LO 06 0 00 01 1 00 10 00		Cumming and Ferry's Addition.
	s by Mrs. Fallas' land, w by Mrs Fallas' land and Fred Hooper's land	16 1 85 48 07 1 00 3 40	less 7% acres	nwkofnwk.22 40 8 20 84 18 1 00 5 17	n 115 ft of lot 18 12 17 3 16 49 1 00 16 82
	sw 1 of sw 1	n % of n e %	by J. Dines. 128 32 50 2 23 59 09 1 00 3 91 swk of nwfi k 30 52 10 67 2 77 43 1 00 14 87	nek of	n 110 ft. of lot 44 13 52 3 51 54 1 00 18 57 Dexter Fraction.
	lot 7 of	nekofswk26 40 5 56 1 45 22 1 00 8 23	ne% of sw %	n K of se V 23 80 418 109 17 100 644	e % of lot 2 2 6 98 1 81 28 1 00 10 07
	lot 7 of	w % of s w % of n w %	w ½ of sw fl ½ 30 92 18 83 4 90 75 1 00 25 48 sw ½ of n w fl ½ 31 50 11 65 3 03 47 1 00 18 15	sex of sex 25 40 196 51 08 100 8 55	e % of lot 3 2 6 98 1 81 28 1 00 10 07
	Town 9 North, of Range 9 West.	n % of s % of s	sek of n w k 31 40 7 92 2 07 32 1 00 11 31	In w 4 of 24 160 8 55 2 22 34 1 00 19 11	bot 6
	e % of se % of nw%	a 4 of n w 4 of	n w 1 of s w 1.31 50 11 65 3 03 47 1 00 16 15 set of s w 1.31 40 7 92 2 07 33 1 00 11 31		
	e % of s e % of nw %	ne x	sek of sek 31 40 7 92 2 07 32 1 00 11 31	nwkofnek.25 40 184 48 07 100 3 39	lot 4
	6 DL W % 8 W % 11 D1 4 D7 1 19 18 1 00 6 94	nex of swit	ne% of sw%	nwkofnwk.25 40 184 48 07 100 3 39	lot 15
	s % e % lot 311 9 45 99 26 04 1 00 2 29 lot 4 of	Town 6 North, of Range 11 West.	less and by T. S. & M. R. R. 34 40 6 01 1 57 24 1 00 8 82	A piece of land com at the sw cor of e % of se %.	flots 2 and 3
	n w ½ of s w ½.14 40 2 97 78 12 1 00 4 87 Beginning 18 rods n of ½ post on s side sec 15 run-	e % of n e % of	se % of sw %	running n 160 rods, e to high banks of the river, thence in a southeasterly course along said high	fi lot 6
	Beginning 13 rods n of 4 post on s side sec 15, run- ning w 16 rods, n 5 rods, east 16 rods, s 5 rods to beginning, 15 50 2 97 78 12 1 00 4 87	swittofswill 5 5 3 31 85 13 1 00 5 29	Town 5 North, of Range 12 West.	banks to the Muskegon and Cedar Springs state	fi lot 10
* Q.	Sex except strip of land 16 rods wide e and w and	Town 7 North, of Bange 11 West. e $\%$ of s w fl $\%$ 4 72 14 03 3 64 55 1 00 19 23 s e $\%$ of ∞ fl $\%$ and 3 160 47 93 12 45 1 92 1 00 63 30 Und $\%$ of a piece of land 50 ft wide off ne'ly side of the following described piece of land com at the intersection of Plainfield road with s boundary line of n $\%$ of seo 18; thence n 29 30 e along center of said road 12 88-100 chs. to said s boundary line; thences 1" w 168-100 chs to said s boundary line; thence n 85" 30" w along said line 21 67-100 chs to beg. 18 625 1 62 25 1 00 9 12 e $\%$ of n e $\%$ of n e $\%$ of n e $\%$ of n e $\%$ of n a d for land 2	s % of n w %	n w % of n w % 25 40 184 48 07 100 3 39 n w % of n w % 25 40 139 37 08 100 2 32 n e % of n e % 25 40 139 37 08 100 2 32 running n 160 rods, e to high banks of the river, thence in a southeasterly course along said high banks to the Muskegon and Cedar Springs state road, thence w along said state road to beginning, 27 79 17 84 664 71 100 24 19 A piece of land com 2 rods w and 5 rods no f s e cor of n e % of se %, and running n 8 rods w 10 70 s a 8	19
	57% rods long n and s off s w cor 15 154 19 04 4 95 76 1 00 25 75	e % of sw fi % 4 72 14 08 3 64 56 1 00 19 23 se % of	nw % of sw %27 40 4 58 1 20 18 1 00 6 96 nw % of ne %27 40 3 68 95 15 1 00 5 78	n e % of se %, and running n 8 rods, w 10 rods, s 8	Drew and Brown's Addition.
	nw 1/ of sw 1/. 22 40 1 18 29 05 1 00 2 47 e 1/ of n 1/ of	Und % of a piece of land 50 ft wide off ne'ly side of the following described piece of land com at the	se ¥ of se ¥ 27 40 28 12 9 91 1 52 1 00 50 55	rods, e 10 rods to beginning, 29 50 62 17 02 1 00 1 81	w % of lot 8 1 8 37 2 17 33 1 00 11 87 lot 18
	ne¼	intersection of Plainfield road with s boundary line	Town 6 North, of Range 12 West.	sek of n w k 35 40 2 68 69 11 1 00 4 45 e k of n w k 35 80 4 11 1 08 16 1 00 6 35	lots 1 and 2
	se ¥ of nw fi ¥.81 40 1 85 49 07 1 00 8 41	said road 12 68-100 che, thence a 50° By e 18 55-100 che;	plank road,	nekofsek 36 40 255 67 10 1 00 4 32	lots 10 and 12, ex-
	w % of sw % of se %	thence s 1° w 108-100 chs to said s boundary line; thence n 89° 30' w along said line 21 87-100 chs to beg.	E % of s % of w 2-5 of n % of s % of ne % of se %.	CITY OF GRAND RAPIDS.	cept parts sold to Hage, Ryder and Lindhout
	Town 10 North, of Range 9 West.	18 6 25 1 62 25 1 00 9 12 e % of ne % of ne % except a strip of land 2	1 25 98 25 04 1 00 2 27 Com at a point 42 rods s and 892 ft w of 14 sec post on e	CITY OF GRAND RAPIDS. Town 7 North, of Range 12 West. Land beginning 16 rods e from s w cor of e ½ of s w ½, running thence n 40 rods, thence w to R. R., thence southerly along R. R to n line of Leonard st, thence e 200 ft to beginning. 18 42 4 28 66 1 00 22 36 Land lying between the Grand Rapids and Indiana R. R. and the Lake Shore Div. of the Chicago and W.	Ellsworth's Addition.
	n w k of se k. 4 40 8 92 2 22 36 1 00 12 60 n k of sw W 6 75 83 10 32 2 69 41 1 00 14 42	rods wide on e side reserved for st,	side sec 1, running thence w 50 ft, s 182 ft, e 50 ft, n 132 ft to beginning	Land beginning 16 rods e from s w cor of e % of s w %,	lot 14
	sw 1 of sw 1 6 35 60 5 16 1 33 21 1 00 7 70	A piece of land on n w ¥, fronting on Fulton st and	1 20 2 25 59 09 1 00 3 93	southerly along R. R to n line of Leonard st, thence	s % of lots 1 and 219 10 60 2 76 42 1 00 14 78 25 ft front on
	sw 1 of n w 1. 7 36 75 548 143 23 100 8 18	rods n and s,	w 80 rods, e 100 ft to place of beginning, running	18 16 42 4 28 66 1 00 22 36	Goodrich by 70 ft
	sw x of sw x 7 38 45 5 48 1 43 22 1 00 8 13 ne x of sw x 9 40 7 02 1 83 28 1 00 10 13	29 1 1997 520 80 1 00 26 97 A piece of land on n w ½ com 20 rods e of n e cor of	thence s 185 ft, e 30 ft, n 185 ft, w 30 ft to beginning, 1 11 56 15 62 100 173 Com at a point 42 rods s and 942 ft w of 54 sec post on e side of sec 1, running thence w 50 ft, s 132 ft, e 50 ft,	Land lying between the Grand Rapids and Indiana R. R. and the Lake Shore Div. of the Chicago and W.	deep off e side lot 2
	s % of se %	cemetery, thence s 10 rods, e 4 rods, n 10 rods, and w	Com at a point 42 rods s and 942 ft w of 14 sec post on	M D D astanding from lot 191 Loonand & Co la	100 0
	s w x 01 s w x 9 40 702 183 22 100 10 13 s ½ 0f s w x 9 80 13 31 345 53 100 18 29 s w ¼ 0f n w ½ 14 40 639 167 26 100 932 s w ¼ 0f n w ½ 14 40 639 167 26 100 932 e ½ 0f n w ½ 16 40 968 252 39 100 13 59 e ½ 0f n w ½ 0f	4 rods 29 25 5 70 1 49 23 1 00 8 42 A piece of land on n w 14, bounded n by Bridge st, e	h las ft to beginning.	excepting therefrom all public sis and alleys,	lot 8
	5 6 1	and s by Larges' land, and w by city line, 29 2 79 73 11 1 00 4 63 A piece of land on n w 14, bounded n by Vander-	1 15 84 22 08 100 209 Com at a point 40 rods s and 80 rods w of e 1/4 sec post on e side sec 1, running thence s 165 ft, e 100 ft, n 165	13 8 21 2 14 33 1 00 11 08 Land on s w ½ of s w ½, beginning 8 rods w from s e	Fralick's Addition. lot 13 2 10 90 2 83 44 1 00 15 17 Grand Addition. e 44 ft of w 85 feet of
		A piece of land on n w X, bounded n by Vander- brook's land, e by highway, s by Datimas' land, and	on e side sec 1, running thence s 165 ft, e 100 ft, n 165 ft, w 100 ft to beginning,	cor, running thence n 40 rods, w 12 rods 7 ft, s 40 rods, e 12 rods 7 ft to beginning, excepting sts and	Grand Addition.
	s ½ of s w ½ of ne ½	brook's land, e by highway, s by Datimas' land, and w by Bockstal's land, 10 2 86 74 11 1 00 4 71	n 15 scres of n	I Land com at intersection of white of Kremont at with	
	se % of ne %24 40 5 56 1 44 22 1 00 8 22 sw % of n w %24 40 5 41 1 40 22 1 00 8 03	29 10 2 86 74 11 1 00 4 71 N % of a piece of land on n w %, bounded n by Lum-	fl % of n e % 8 15 8 18 88 13 1 00 5 08	the n line of Springfield at thence w to the w line	30 ft Buchanan st com. 35 ft n of the se cor lot 12 blk
	nek ofsek	and w by DeYoung's land,	N w fl % n of Grandville road and s of Grand river, 8 55 50 20 87 5 48 83 1 00 28 18	s 86 9-12 ft to place of beginning.	15, thence n 30 ft and of that width 50 ft deep across said lot, 15 10 60 2 76 42 1 00 14 78
	w % of se %	A piece of land on n w 14, bounded n by Bosharen's land, e by Holland st, s by Koernoljes' land and w		23 21 64 5 62 87 1 00 29 18	A H H H
	nek of nek	land, e by Holland st, s by Koernoljes' land and w	Avery, w by 1/2 sec line, ex 11/2 ato R. R. 8 33 50 10 13 2 63 41 1 00 14 17	sec, thence w 50 ft, n 100 ft, e 50 ft, s 100 ft to place of	ne 1 of lot 14 5 9 62 2 40 37 1 00 13 03
	sek of new 25 40 6 66 1 78 97 1 00 9 65		w 2-7 of e 7-16 of		lot 18 6 13 25 3 44 53 1 00 18 22 lot 19 6 15 90 4 14 64 1 00 21 68
	sek of sek	n by Vanderberg's land, e by an alley, and s by	s % of se % 12 10 7 02 1 82 28 1 00 10 12 wpt of n w % of	the process of the process of the second sec	e 22 ft lot 11 and w 22 ft lot 12
	sw % of n e %.26 40 5 91 1 54 24 1 00 8 69	Orchard st, 29 6 27 1 64 25 1 00 9 16	se¥12 17 12 64 8 29 51 1 00 17 44	24 18 94 4 92 76 1 00 25 62	
	Manual I was a state of the second state of the second state of the		Internet with the second se		

			J	
LANDS.	Town 10 North, of Range 9 West.	Town 7 North. of Range 11 West.	Town 6 North, of Range 12 West.	CITY OF GRAND RAPIDS. Town 7 North, of Range 12 West.
DFFICE, smber 31, 1890. {	Section. Acres. 100ths. Am't of Taxes. Interest Fee. Collect' Fee. Total.	Bection. Acres. 100ths. Am't of Taxes. Interest Deliect'	Section Section Acres. Joutha. Am't of Taxes. Interes Fee. Charge	Section. Acres. 100ths. Am't of Taxes. Interest. Feollect'n Feol. Charges. Total.
to the State for and described in forwarded to the	nek	A piece of land on s w %, bounded n by Fuller's st, e by Carroll's st, s by Murphy's land, and w by an alley, 29 20 86 56 22 38 03 4 \$1 00 312 13 A piece of land bounded e by Baker's land, n by	w 43-50 of s × of s e ×	A parcel of land on sec 26 com at the n w cor of Indi- ana and Veto sts, running thence n 100 ft, w parallel with Veto st 886 ft to w line of blk 31, Shepard's ad-
y, will be sold at the county seat, at the time and sales, if not pre- ling to law.	nek of nei k being n 40	A piece of land bounded e by Baker's land, n by (rosse's land, w by Stromsand's land, and s by Fulton st. 29 2 + 11 40 296 48 100 15 82 A piece of land bounded n by Phillipson's land, e by an alley, w by DeYoung's land, s by Yandyne's. 29 14 7 42 193 30 100 10 65	said 1% acres being 20 rods in length e and w by 12 rodsn and s. 12 1 50 \$1 21 \$0 32 \$0 05 \$1 00 \$2 58 Com at the intersection of the n line of sec 12 with the w line of the 4. R. & I. R. R. main line running thence w on said n line 4 4-100 chs, s 10 chs, e 1 81-100 chs, to the w line of said R. R. thence northeast	dition, produced northerly, there e son said line 100 ft to n line of Veto st, thence e 853 ft to beginning, 26 \$8 07 \$2 09 \$0 32 \$1 00 \$11 48 A piece of land com 2 cMs and 5 links s and 20 chs e of
er after they are	acres of lot 1. 35 40 4 43 1 14 18 1 00 6 75 n e 4 of s w 4 .35 40 3 91 1 01 16 1 00 6 08 n 4 of n w 4 of s w 4	A piece of land on w × of s w × com 14 rods w of n e cor w × of s w ×, thence s6 cha 16 links, w 1 ch 53 links, n 6 chs 16 links, e 1 ch 53 links.	erly along the wine of said R. R. to beginning, $12 \ 281 \ 209 \ 55 \ 08 \ 100 \ 372$ Com at a point on the n line of sec 12, which is 270-100	the n w cor of sec 36, thence s 2% chs, w 5% chs, n e on center line of Grandville ave, 2 chs 69 links, e 4 chs 2 links to place of beginning, except the part used by R. R. co.
or Taxes of 1887, May last, will be aption prescribed	w % of e % of n e %	29 2 17 11 4 45 68 1 00 23 24 A piece of land com 20 rods e of n w cor of se % of n w %, thence e 20 rods, s 20 rods, w 20 rods, n 20 rods to place of beginning, 32 2 50 5 83 1 51 23 1 00 8 57	c w of n e cor of w % of n w %, running thence w on said n line 3c, s 10 c, s 3c, n 10 e to beginning, 12 3 181 47 07 100 3 35 w 2-80 of e 79-80 of s % of s s %B 2 49 12 02 100 163	36 53 00 13 79 2 12 1 00 69 91 That part of n e ¥ com 110 ft w of n w cor Division and McConnell sts, thence running n 125 ft, w 123 ft, s 125 ft, e 123 ft to beginning, 36 39 75 10 33 1 59 1 00 52 67
Y H. APLIN, uditor General.	Town 5 North, of Range 10 West.	W % of w % of ne % of s w %. 32 10 21 82 568 87 100 29 37 A piece of land from n end of e % of n w % of 33 12 23 28 605 93 100 31 28	n % of e % of n e %	36 39 75 10 33 1 59 1 00 52 67 Allyn's Addition.
les. ln.	X of	N pt of n \ of s w \ x. 34 20 18 62 4 84 74 1 00 25 20 A piece of land on s w \ bounded s by Clinion road, w by Miller's land, n by Reed's Lake, e by Mulr's land, 34 6 6 98 1 82 28 1 00 10 08	and Broadway, owned by Jacob Bogardus, and 1-5 a to W. Misner, 18 40 15 30 4 01 62 1 00 21 02 Com at the n e cor of vacant blk 4 w addition to the video of Grandrulla running themes 400 ft \$10	G. M. Barker's Subdivision. lot 28
of Kent in Chan- nditor General of shows that the	saw mill and yard in n e corof w fr of	34 6 6 88 1 82 28 1 00 10 08 Town 8 North, of Range 11 West. N pt of n e ¥ of n w ¥.	ft, n 400 ft along the highway, e along the line of the U.S. military road to place of beginning, 18 50 154 40 05 100 300 Com 116 ft w of the n e cor of vacant blk 4 w addition	lot 28 5 46 1 42 22 1 00 8 10 lot 48 5 46 1 42 22 1 00 8 10 lot 58 5 46 1 42 22 1 00 8 10 lot 82 6 83 1 78 97 1 00 8 10
y shows that the th and marked tion of all lands hich taxes were erein, and which	Town 6 North, of Range 10 West.	A piece of land com 38 rods e and 39 rods and 14 links s of n 34 post, see 1, thence e 10 rods, s 16 rods, w 10 rods, n 16 rods to beginning,	to Grandville, running s 400 ft, w 15 ft to χ line of sec 18, n on $\frac{1}{2}$ line of said sec 400 ft, e 16 ft to begin- ning, 18 16 4 27 1 11 17 1 00 6 55 Com at a point on the s sec line of sec 21, which is 36	Iot 114
non-payment of n paid; together es, with interest for sale, and col-	of road and s pt of same e of road	1 1 321 84 13 100 5 18 A piece of land com at a point 20 rods e and 14% rods s of n % post sec 1, thence s 4 rods, e 10 rods, n 4 rods, w 10 rods to beginning,	rods e of the w $\frac{1}{2}$ line of said sec, running thence northeasterly to a point which is 53 $\frac{1}{2}$ rods e of said w $\frac{1}{2}$ line of said sec, thence e on $\frac{1}{2}$ sec line of sec 21 to the w line of L. S. and M. S. H. R., so called,	lot 14
ach of said par-	e ½ of ne ½11 80 11 43 2 98 46 100 15 87 ne ½ of se ½11 40 572 148 23 100 8 43 nw ½15 160 25 83 6 72 103 100 34 58	1 25 161 41 06 100 308 A piece of land com at a point 20½ rods s of n ½ post sec 1, thence s 8 rods, e 10 rods, n 8 rods, w 10 rods to beginning. 1 50 161 41 06 100 3 08	thence southeasterly along the w line of said K. R. to the s sec line, thence w 36 rols to beginning, 21 44 50 6 14 1 60 25 1 00 8 99 That part of the set & that liese of L. S. and M. S. R. R., Kal div 21 145 51 16 13 51 2 08 1 00 68 52	ock. n't of xes. terest arges. Arges.
General as delin- s for said years nt returns were 889.	B % of s w %	ne% of sw% 6 40 7 30 1 90 29 1 00 10 49 se% of sw% 9 40 5 02 1 30 20 1 00 7 52	sw ½ of	m √
d avers that the f advertising and fees for personal re such personal	n w ¼ of n e ¼ .23 40 4 94 1 28 20 1 00 7 43 s w ¼ of n e ¼ .23 40 11 26 2 96 45 1 00 15 77 s w ¼ of n e ¼23 40 4 94 1 28 20 1 00 7 42 Town 8 North, of Range 10 West.	Land on n end of e % of n w %.	w % of n e %	Bradford's Addition.
lien on the sev- schedule. It the said taxes ined unpaid for	w % of n e %25 80 16 49 4 28 66 1 00 22 43 Town 9 North, of Range 10 West.	14 25 5 62 1 46 22 1 00 8 30 N % of n e % of n e % N 10 acres of s w % of s e %. 17 10 1 23 32 05 1 00 2 60	N ½ of n ½ of n w ¼. 35 40 4 62 1 21 18 1 00 7 01 Town 7 North, of Range 12 West.	lot 21
lay of July next eral, and the said same being now set forth, your of the State of	set of ne 1 6 40 3 25 85 13 1 00 5 23 A piece of land com. at ne cor. n w fi ½ running s 40 rods, w 20 rods, n 40 rods, e 20 rods to piace of be- ginning, 6 5 2 45 64 10 1 00 4 19	10 acres in square form in the n w cor of 40 acres of s end of w % of s w %, 19 10 2 60 67 10 1 00 4 37	4 50 63 15 03 100 182 Com 40 rods e of s w cor lot 2, thence n 20 rods, e to Alpine road, southeasterly on road to sline of lot 2,	lot 1
d lands, for the f taxes, interest, d other expenses	A piece of land com. 46 1-100 rods e of n w cor of n w fi 34, thence e 45 1-100 rods, s 121 45-100 rods, w 45 1-100 rods, n 121 45-100 rods to place of beginning. 6 35 6 98 1 83 25 1 00 10 08	n ½ of n e ¼20 80 9 67 2 51 39 100 13 57 A piece of land com. at the ½ post on n side sec 22, thence s on ¼ line lù chs, e parallel with n line of sec 14 chs, n 35%, w 7 chs 66 links, thence n 14°, w 4	thence w to beginning. 18 2 9 23 2 40 37 1 00 18 00 Com at w line of lot 4 149 ft n of n line of Leonard st, thence n 50 ft, e 100 ft, s 50 ft, w 100 ft to beginning. 14 2 72 71 11 100 4 54	A piece of land com at the s e cor lot 1; thence nor- therly along the w line of Waterloo st 23 85-100 ft; thence westerly at right angles with said w line of Waterloo sto the w line of said lot 1, thence e to place of beginning.
ntained therein, it of legal fees for case where such in Sec. 53 of Act	N w fl ¼, except 35 acres deeded to Vincent Goldsmith and 35 acres deeded to Mary Goldsmith and 5 acres deeded to J. M. Landers, 6 125 30 16 7 84 1 21 1 00 40 21	n w 14	n w $\frac{1}{2}$ of s w $\frac{1}{2}$, 25 40 55 16 14 34 2 21 100 72 71 Com at n w cor lot 7, blk 8, Stoner's add, thence w 74 ft, s 30 ft to n line of Bridge st, thence southeasterly	und 3-16 of lot 20 2 65 69 11 1 00 4 45 und 3-16 of lot 21 2 65 69 11 1 00 4 45
can for the year	set of ne ¼10 40 174 46 07 100 327 e¼ of ne ¼ of nw ¼	Town 9 North, of Range 11 West. w % of n e % of n w % of n w % 1 5 68 18 03 100 189 n w % of n w %	to s w cor lot 7, thence n to beginning, 25 124 35 05 1 00 2 62 Lot 2, except 3 acres, 19 perches described as follows: Com at n e cor of said lot 2, running thence south-	und 3-16 of lot 23 2 65 69 11 1 00 4 55 und 3-16 of lot 24 2 65 69 11 1 00 4 45 und 3-16 of lot 25 2 65 69 11 1 00 4 45
etc.	W $\stackrel{\text{w}}{}$ of s w $\stackrel{\text{w}}{}$ except z acres on r ende of s w $\stackrel{\text{m}}{}$ of s w $\stackrel{\text{m}}{}$ $\stackrel{\text{m}}{}$ 18 8: 12 66 3 30 51 1 00 17 47 A piece of land com 55 rods s from n e cor of s e $\stackrel{\text{w}}{}$, thence s 15 rods, w 160 rods, n 15 rods, e 160 rods to	of n w ½ 1 10 1 87 35 05 1 00 2 77 s % of n w ½ of n w ½	erly along g line of said lot 2 11 chs 12 links, to a post on the bank of Grand river, thence southwest- erly along the bank of Grand river 2 chs to a post, thence n $?^{\circ}$ w 6 chs 90 links, to a post at the root of	und 3-16 of lot 27 2 65 69 11 1 00 4 45 A. Campau's 2d Addition. lot 18 and n 10 ft of
uditor General.	place of beginning. 19 15 2 67 70 11 1 00 4 48 N pt of se % of se %. 19 25 5 73 1 48 23 1 00 8 44	s 40 rods, w 24 rods, thence n to place of beginning, 1 6 2 43 62 10 100 4 14 All of n ½ of s e ½ of s w ½ w of G. R. and I. B. R. 1 15 1 37 35 05 10 1 277	a large linden tree, thence n 23°, w 5 chs 40 links, to a post on n line of said lot 2, thence easterly along n line of lot 24 chs 46 links, to place of beginning, containing 3a, 19 perches, more or less, 34 di 11 lof 2 88 44 1 00 15 38	lot 17
West.	E pt of n % of s e % except % acre deeded to church, 21 49 8 61 2 23 34 1 00 12 18 Town 10 North, of Range 10 West.	e ½ of se ½ of s w ½ of sw ½ 1 5 68 18 08 100 189 Com 15 chs 71 links s and 12 rods w of the center of	Town 9 North, of Range 12 West.	lot 19
Collect's Fee. Charges Total.	e ½ of n e fi ½ 1 91 30 17 52 4 55 70 1 00 23 77 n w fi ½ of n e fi ½	beginning, 1 20 81 21 03 100 205 Com 255% ft w of where the w margin of the G. R. and I. R. H. crosses the e and w % line, thence w 4 rods, s 15 rods, e 4 rods, n to place of beginning.		lot 3
\$0 55 \$1 00 \$20 37 West.	se k of	L 243 63 10 100 4 16 ne% of ne%6 40 4 38 1 15 18 100 6 71 w% of ne%6 80 5 92 1 34 24 100 8 70	e ¹ / ₄ of n e ¹ / ₄	A. Campau Plat, Morgan and Pierce Sub. of Lot 16. lot 4
10 1 00 4 45 West.	n w ½ of s w ½. 7 62 8 62 2 19 84 1 00 11 29 W ½ of n e ½ of n w ½ less 5 acres off e side, 9 15 1 18 31 05 1 00 2 54 s a ¼ of n w ½ 9 40 4 19 109 17 100 6 45	n w ½ of n w ½ 6 40 4 07 1 06 16 1 00 6 28 se ½ of n w ½ 6 40 4 70 1 23 19 1 00 7 12 n w ½ of sw ½ 6 40 4 42 1 16 18 1 00 6 76 sw ½ of sw ½ 6 40 3 38 87 14 1 00 5 38	5 22 100 5 22 n ½ of n e ½ 6 22 44 6 77 1 75 27 100 9 79 n e ½ of n w ½ 6 45 75 3 47 90 14 100 5 51 w ½ of n w ½ 6 68 13 5 22 1 35 21 100 7 78	A. Campau Plat, Perkin's Sub. of Lot 1. lot 1
49 1 00 18 56 PIDS. on.	n % of n e %12 80 28 03 7 28 1 12 1 00 37 42 se % of n e %12 40 14 01 365 56 1 00 19 22 w % of se %12 80 5 56 1 45 22 1 00 8 23 se % n w %15 40 3 50 90 14 1 00 5 54	e % of n w % of n w %	site on ne cor) 9 159 39 54 10 27 1 58 1 00 52 39 ne ½ of ne ½10 40 3 48 91 14 1 00 5 53	lot 12
17 1 00 6 88 17 1 00 6 88 17 1 00 6 88 17 1 00 6 88	S w % of s w % 1.0 40 5 31 88 10 100 5 35 Com 10 rods n and 4 rods east of the center of sec 18 running n 8 rods, e 8 rods, s 8 rods, w 8 rods to begin- ning 18 9! 23 04 100 218	n ½ of ne ¼ of nw ¼	set of net 10 40 3 48 91 14 100 5 53 nwk of nwk 10 40 6 33 1 65 25 1 00 9 23 sk of nwk 10 80 18 35 478 73 100 24 88	Clancy's Addition. lot 22 4 10 1 07 16 1 00 6 33 Colt and Co.'s Addition.
17 1 00 6 88	Com 26 rods e and 10 rods n of the center of sec 18,	w 14	swig of se 1/210 40 3 48 91 14 1 00 5 53	w 25 ft of lot 20 8 27 31 7 10 1 09 1 00 36 50

	CITY OF GRAND RAPIDS. Grove and Brewer's North St. Addition.	CITY OF GRAND RAPIDS. Joseph Penny's Addition.	CITY OF GRAND RAPIDS. Tanner Taylor's Addition.	VILLAGE OF GRANDVILLE. Western Addition.	Boynton and Judd's Lake Addition. Town 7 North, of Range 11 West,
	running thence n on w line of Alpine ave 48% ft and extending w of uniform width 130 ft,	n ½ of lot 2	9 2 2 2 2 2 2 2 2 2 2 2 2 2 2 2 2 2 2 2	lot 3	Judd's Sub. of lots 1, 13, 14, 15, 22 and 23.
	Hogeboom's Addition. lots 1 and 7 1 9 77 2 55 39 1 00 18 71 S. Holcomb and J. Burton's Subdivision. lot 13	lot 13	10t 9 4 18 109 17 100 6 44 10t 10	lot 15	1015 34, 45, 46, 47, 48 and 49 465 1 20 19 100 7 04 1015 57 and 58 1 41 37 06 100 2 84 Ed. L. Briggs' Addition to City of Grand Rapids. Town T North 2 84 100 2 84
	lot 7 except n 42 ft and s $\frac{1}{3}$ of lot 8 1 17 99 4 68 72 1 00 24 39 66 ft n and s by 132 ft e and w front on w line Charles st com at s e cor blk 2, Southwick's addition, va- cated, 9 17 73 4 61 71 1 00 24 05 55 ft n and s by 132 ft e and w, com s w cor blk 1 Southwick's add 10 13 64 3 54 55 1 00 18 73 99 ft n and s by 132 ft e and w, com at se cor blk 1 Southwick's add 10 24 55 6 38 98 1 10 32 91 A piece of land com at a point 16 ft s and 100 ft e of 5 w cor of blk 2, thence running e 32 ft, thences 50 ft,	$ \begin{array}{cccccccccccccccccccccccccccccccccccc$	lot 410 5 58 1 46 22 1 00 8 26 lot 510 5 58 1 46 22 1 00 8 26 lot 610 5 58 1 46 22 1 00 8 26 lot 710 5 58 1 46 22 1 00 8 26 lot 710 5 58 1 46 22 1 00 8 26 lot 810 5 58 1 46 22 1 00 8 26 lot 810 5 58 1 46 22 1 00 8 26 lot 812 9 77 2 55 39 1 00 13 71 lot 9. otherwise) known as lot 2, blk } 9 77 2 55 39 1 00 13 71	rods, e 16% ft, s 10 rods, w to beginning, 21 06 01 100 128 Town 6 North, of Range 9 West. Land 60 rods n of the % stake on w line see 1 = 12 rods.	S. A. Brown's Subdivision. Town 6 North, of Range 12 West. lot 9. 6 88 ft of lots 41 and 42. 5. 4 82 1 26 19 1 00 7 27
	Southwick's add 10 24 55 6 38 98 1 00 32 91 A piece of land com at a point 16 ft s and 100 ft e of s w cor of blk 2, thence running e 32 ft, thence s 50 ft, thence w 32 ft, thence n 50 ft to beginning, 1 63 43 07 1 00 8 18 Hollister and Boyd's Addition. lot 5	Porter's Addition. lot 16	lot 10, otherwise known as lot 3, blk 9, Long's Addition) 12 9 77 2 55 39 1 00 13 71 lot 11, otherwise known as lot 4, blk 9, Long's Addition) 12 9 77 2 55 39 1 00 13 71 lot 12, otherwise	Land com 32 rods e and 13 rods n of ¼ stake on w side sec 1, n 10 rods, e 16% ft, s 16 rods, w to beginning, sec 1, 21 06 01 100 128 Avery's Plat.	Rapids. Town 7 North, of Range 11 West. lot 101 1 1 <td< td=""></td<>
	w 36 31-100 ft of 10t 74 8 18 2 13 33 1 00 11 64 lot 101	$\begin{array}{cccccccccccccccccccccccccccccccccccc$	known as lot 5, blk 9, Long's Addition 12 5 58 1 46 22 L 00 8 26 known as lot 6, blk 9, Long's Addition 12 5 58 1 46 22 1 00 8 26 known as lot 6, blk 9, Long's Addition 12 5 58 1 46 22 1 00 8 26 known as lot 7, blk 9, Long's Addition 12 9 77 2 55 39 1 00 13 71 19 15, otherwise 1 19 16, otherwise 1	11, w to beginning and 16 ft off send lot 1, 11 5 00 1 30 20 1 00 7 50 Lot 4 and 4 rods e and w by 3 rods n and s out of s e coriot 3, 35 25 07 01 1 00 1 33 lot 10	lot 10
	10t 131	lot y, except s part 6 2 79 73 11 100 4 63 sold to city 6 5 58 1 46 22 100 8 26 lot 20 6 5 58 1 46 22 100 8 26 lot 20 6 2 79 73 11 100 4 63 lots 21, 22, 32 and 24. 6 13 96 3 63 56 100 19 15 Powers' Second Addition. 2 2 2 2 2 3	known as lot 8, blk } 9, Long's Addition 112 9 77 2 55 39 1 00 13 71 lot 5	9	Everett's Addition.
	The e 24 ft lot 16 and w 28 ft of lot 17, extending s from Crosby st 150 ft, 3 83 1 00 15 1 00 5 98 C. Jones' Addition. 0 15 2 13 33 1 00 11 64 Kellogg's Addition. 100 ft e and w by 190 ft n and s, com 150 ft w of n w cor 100 ft w of n w cor	lots 1, 2 and 6 8 11 16 2 90 45 1 00 15 51 lot 7 8 2 79 73 11 1 00 4 63 That part of Powers' 2d Add. which lies wo f the e line of Clinton st, s of the s line of Observatory st, e of e line of N Division st and n of n line of Mason st. 69 78 18 15 2 79 1 00 91 72 Remington Addition.	$ \begin{bmatrix} \text{lot} 25, \dots, 17 & 558 & 146 & 22 & 100 & 8 & 25 \\ \text{lot} 26, \dots, 17 & 558 & 146 & 22 & 100 & 8 & 25 \\ \text{lot} 1, \dots, 18 & 4 & 18 & 109 & 17 & 100 & 6 & 44 \\ \text{lot} 2, \dots, 18 & 4 & 18 & 109 & 17 & 100 & 6 & 44 \\ \text{lot} 2, \dots, 18 & 4 & 18 & 109 & 17 & 100 & 6 & 44 \\ \end{bmatrix} $	Lee's Addition. lot 1	lots 3, 15, 16, 17, 22 and 23,
•	100 ft e and w by 180 ft n and s, com 150 ft w of n w cor blk 2, Holbrook's Add., 27 28 7 09 1 09 1 00 36 48 Kendall's Second Addition. s 55 ft of lot 518 21 85 5 69 87 1 00 29 41 Kent Plat. e 30 ft of lot 2123 71 11 1 00 4 55 That part of lot 23 com 120 ft w of Ellworth aye on the	und ½ of w ½ of lot 4	lot 9		Town 7 North, of Range 11 West. lots 1 and 2
	n line of Oak st, thence n 50 ft, w about 100 ft, s 50 ft, e along Oak st to place of beginning. 28 50 6 89 1 06 1 00 35 45 s 37% ft of lot 242 16 39 4 26 66 1 00 22 31 und 54 of lot 254 18 45 4 80 74 1 00 24 99 lot 376 66 1 00 22 31	W so to be to be in second for 10 running n from 11th st 74 ft, N 4 92 128 20 100 7 40 Roberts' Addition. 10t 1	lot 15	Land com at a point on the sw cor of blk 6, n 8 rods along Hudson st, e 8 rods parallel with Grand st, s to Grand st, westerly along Grand st to beginning, 6 18 68 3 56 55 161 18 70	10t 20 70 11 100 4 51 Fisher's 2d Addition, City of Grand Rapids. Town 7 North, of Range 11 West. 101 10t 7 3 6 23 163 25 100 9 11 E. P. Fuller's Subdivision. 7 5 5 20 9 11
	lot 383 35 50 9 23 1 42 1 00 47 15 n ½ of lot 474 5 56 1 46 22 1 00 8 26 lot 483, 457 and 498. 55 82 14 51 2 23 1 00 73 56 lot 567, except part on n w cor for st 47 45 12 33 1 90 1 00 62 68 Kent Plat, Canal Basin. und ½ of s 17 ft of mill lot D 10 92 2 83 44 1 00 15 19	Peter Roberts' Addition.	P. Tregent's Sub.	rods, e 20 rods, s 15 rods and w to beginning. 1 50 39 06 100 2 95 Land com 25 rods e and 3 rods n of ¥ stake on w line of sec l, n 10 rods, e 3 rods, n 10 rods, e 4 rods, s 20 rods, w to beginning. 3 50 91 14 100 5 55	H. H. Dennis' Sub. lot 24
	Leonard & Co.'s Addition. lot 8	e 32 ft of lot 1, w Broadway st 10 77 2 80 43 1 00 15 00 s 82 ft of lot 62 w Broadway st. Scribner and Turner's Addition, w 35 ft of lot 314 32 46 8 44 1 30 1 00 43 20 lots 13 and 1421 94 67 24 62 8 79 1 00 124 08	Tryon's Addition.	Com 90 ft n of se cor lot 1, thence w 82 ft, n 21 ft, e 82 ft, s to place of beginning, 2 92 75 12 100 4 79 A plece of land 10 rods wide off n end of lot 3, 2 92 75 19 100 4 79	Martin Hockstra's Subdivision. Town 6 North, of Range 12 West. lot 2
	lot 476	Scribner and Turner's Second Addition. lot 14	n 30 ft of lots 9 and 105 8 812 10 11 55 10 12 11 82 10 12 11 82 10 12 11 82 10 12 11 82 10 12 11 82 10 12 11 82 10 12 11 82 10 12 11 82 10 12 11 82 10 12 11 82 10 11 15 10 11 15 10 11 10 11 10 11 10 10 11 10 11 10 10 11 10 11 10 10 11 10 11 10	6 81 1 78 27 1 00 9 86 Com 86 ft e of s w cor of lot 44, thence n 60 ft, e 22 ft, s 60 ft, thence w to place of beginning, 2 92 75 12 1 00 4 79 Com at s e cor of lot 57, thence w 100 ft, n 45 ft, e 100 ft, s to place of beginning, 1 95 60 68 1 00 3 88	lot 29
	lot 11	A. L. Skinner's Addition.	lot 68	Com 101 ft n of s c cor of lot 130, thence n 41 ft, w 23% ft, s 41 ft, c 23% ft to beginning, 49 13 02 1 00 1 64 lots 152 and 154 9 73 2 55 39 1 00 13 55	lot 13 1 71 44 07 1 00 3 22 McKee Bros.' Addition to City of Grand Rapids.
	100 It of uniform width.	Smith's Addition. lot 171 68 19 17 72 2 73 1 00 89 64 Canton Smith's Addition. lots 25, 27 and 281 47 70 12 40 1 91 1 00 63 01 lot 263 7 85 2 07 32 1 00 11 34 Smith and Van Allen's Addition.	Part of lots 1 and 2, com 64% ft e of n w cor lot 1, being 40 ft e and w by 88% ft n and s, 3 16 37 4 25 65 1 00 22 27 s % of lot 3 3 17 73 4 61 71 1 00 24 06	out lot 233, lacres, 2 62 75 12 10 13 60 out lot 233, lacres, 2 62 75 12 10 4 79 Town 9 North, of Range 11 West. A lot bounded on the s by Spring st, on the w and n by land owned by Wm J Black on the s but Alles	John T. Miller's Addition. Town 7 North, of Range 11 West.
	16 42 4 28 66 1 00 22 36 Land beginning at the intersection of the sline of Leonard st with the eline of Muskegon st running thence s along the eline of Muskegon st 2945 ft, thence e 124 ft, n 2945 ft, w to beginning, 20 81 5 42 83 1 00 28 06 Land beginning 104 rods n from n w cor of blk 9, run- ning thence n on eline of Muskegon st 5 rods and	Land on town lot 2 beginning 254 4-7 ft n from s e cor of said lot, running thence n 43 3-7 ft, and extending w of uniform width 110 ft, 13 14 3 42 53 1 00 18 09 s 80 ft of gore block 4 5 47 1 42 22 1 00 8 11	5	thence s 10 rods, e 4 rods, n 10 rods, thence w to place of beginning, sec 36, 49 13 02 1 00 1 64 Com 32 rods s and 12 rods e of the n w cor of s e X of n w X thence s 10 rods, e 10 rods, n 10 rods thence w to	100 5
	extending e of uniform width 124 ft, 4 38 1 14 18 1 00 6 70 Land beginning 124 ft e of n w cor of blk 9, running thence e 20 ft and extending n of uniform width 112 rods, 3 83 1 00 15 1 00 5 98 E. L. McConnell's Addition.	e 32 ft lot 3 1 21 82 5 67 87 1 00 29 36 w 34 ft of lots 3 and 1 17 73 4 61 71 1 00 24 05	lot 13	lots 4, 5, 6 and 13 3 8 85 2 30 35 1 00 12 50 lots 1, 5 and 3 and e % of lot 4	Robinson's Fair Ground Addition. Town 6 North, of Range 11 West. w 50 ft lot 32 1 56 41 06 1 00 3 63 Southwick & Wright's Addition. Town 7 North, of Range 11 West.
1	lot 7	Stewart and Ive's Addition. A piece of land com at n e cor of n w ½ blk 15, run- ning thence s 7 rods, thence w 3 rods, thence n 7 rods, thence e 3 rods to beginning, 15 6 98 1 81 28 1 00 10 07 Stewart and Luck addition	10t 2 and 3	lots 3, 4, 5 and 1013 19 49 5 06 78 1 00 28 33 lot 1	lot 2 1 94 51 08 1 00 3 53 lots 3 and 4 3 85 1 01 15 1 00 6 01 lots 6 and 7 3 85 1 01 15 1 00 6 01 lots 6 and 7 3 85 1 01 15 1 00 6 01 lots 11 and 12 3 85 1 01 15 1 00 6 01 lot 13 1 94 51 08 1 00 3 53 lot 14 1 94 51 08 1 00 3 53
	lot 0	Page's Sub. One acre of land in square form in s e cor of blk 16, Stewart and Ive's Addition, except 65 ft n and s by 208 71-100 ft e and w on the n side sold to Julia A. Campau, and except 50 ft e and w by 140 ft n and s in swort to Halman	80 ft, n 17 ft, w 80 ft, s 17 ft to beginning. 13 77 19 06 100 196 6 % of lots 5 and 616 4 66 1 22 19 100 7 07 18 by 185 ft on s side of lot 2 and 4 ft off n side lot 3- 100 ft back, 20 81 04 8 08 1 24 1 00 41 86 w % of lots 2 and 3.22)	the place of beginning, 2 65 69 11 1 00 4 45 Ware's Addition. lot 5	Stewart's Plat. Town 7 North, of Range 11 West. w % of
	lot 43	Stewart and Ive's Addition. Skinner and Provin's Sub. w % of blk 1, except lots 13 and 14 for st 1 33 50 8 71 1 34 1 00 44 55 Stocking and Allan's Addition	s % of lot 4	VILLAGE OF SEGWUN. lot 281 1 82 47 07 1 00 3 26	Town 7 North, of Range 11 West. lot 34 1 94 51 08 100 3 53 lot 42 2 33 61 09 100 4 63 White's Second Addition. Town 7 North, of Range 12 West 1 6 52 1 70 26 100 9 45 s % of lot 17
	Northrop's 2d Addition. lot 5 12 28 3 20 49 1 00 16 97 lot 10	n % of lot 1	lots 1, 4, 5 and 848 9 50 2 47 38 1 00 18 35 w % of48 80 22 03 1 00 2 05	Land com 500 ft w of Mich avenue on front st, w 40 ft, north to B. R. land, e 40 ft. s to beginning, sec 11, 1 20 31 05 1 00 2 56 VILLAGE OF SPARTA. Town 9 North, of Range 12 West. s e % of s w %, less R. R., sec 14, 15 }	$\begin{array}{cccccccccccccccccccccccccccccccccccc$
	and s 30 ft lot 17. { 2 5 47 1 42 22 1 00 8 11 Page's Subdivision. lot 4 1 5 58 1 46 22 1 00 8 26 Joseph Penny's Addition. lot 3 1 16 37 4 25 65 1 00 22 27 lot 4	Lots 30, 81 and 32, otherwise known as lot 1, blk 2, Long's addition 3 54 84 14 95 2 19 1 00 79 20	1015 1.5 1.5 1.6 1.00 5 1.5 1015 1.5	Innman's Addition. lot 14, less 12 ft off 4 75 1 25 19 1 00 7 19 Nash's Addition.	AUDITOR GENERAL'S OFFICE.
	10t 10	e to wine of ionia st 200 ft, thence n on wine of Ionia at about 234 ft to land owned by O'Keefe, thence wat right angles with Ionia at 100 ft, thence s 20 ft, thence southwesterly about 115 ft, thence w to allow of Owned at the bedrafter	4, w to R. R., a trds, e to a point due not beginning, s to beginning, sec 36, 90 22 03 100 205	X of lot 15	Notice is hereby given that the State of Michigan has filed in the Circuit Court for the County of Kent in Chancery, a petition of which the forego- ing is a true copy; that it claims a decree against each parcel of land therein described for the amounts
ar de la composition de la composition Composition de la composition de la comp	lot 16 2 16 37 4 25 65 1 00 22 27 lots 23 and 24 2 76 38 19 86 3 06 1 00 100 20 lot 12 3 10 90 2 83 44 1 00 15 17 lot 13 3 10 90 2 83 44 1 00 15 17 lot 14 3 10 90 2 83 44 1 00 15 17 lot 16 3 10 90 2 83 44 1 00 15 17 lot 16 3 10 90 2 83 44 1 00 15 17 lot 16 3 10 90 2 83 44 1 00 15 17 lot 16 3 10 90 2 83 44 1 00 15 17 lot 17 3 10 90 2 83 44 1 00 15 17 lot 18 3 10 90 2 83 44 1 00 15	0 0	100 145 100 145 100 145 100 145 100 145 100 145 100 145 100 145 100 145 <td>Barclay and Stevens' Addition to Oity of Grand Rapids. Town 7 North, of Range 11 West. 10t 13</td> <td>provided in Section 55 of Act No. 185, Laws of 1889; that such petition 55 of Act No. 185, Laws of 1889; that such petition will be brought on for a hearing and decree at the next term of said Court, to be held on the first Monday of March. 1891, at Grand Rapids, in said County of Kent, that all per- sons interested in such lands and desiring to con- test the lien claimed thereon for such taxes or any</td>	Barclay and Stevens' Addition to Oity of Grand Rapids. Town 7 North, of Range 11 West. 10t 13	provided in Section 55 of Act No. 185, Laws of 1889; that such petition 55 of Act No. 185, Laws of 1889; that such petition will be brought on for a hearing and decree at the next term of said Court, to be held on the first Monday of March. 1891, at Grand Rapids, in said County of Kent, that all per- sons interested in such lands and desiring to con- test the lien claimed thereon for such taxes or any
	lot 18 3 10 90 2 83 44 1 00 15 17 lot 19 3 10 90 2 83 44 1 00 15 17 lot 20 3 10 90 2 83 44 1 00 15 17 lot 20 3 10 90 2 83 44 1 00 15 17 lot 22 3 10 90 2 83 44 1 00 15 17 lot 22 3 10 90 2 83 44 1 00 15 17 lot 22 3 10 90 2 83 44 1 00 15 17 lot 23 3 10 90 2 83 44 1 00 15 17 lot 24 3 10 90 2 83 44 1 00 15 17 lot 18 4 10 90 2 83 44 1 00 15 17 lot 18 4 10 90 2 83 44 1 00 15 17	Lots 30 and 40, bik 4, otherwise known as lots 2 and 3, blk 3, Long's Add, 4 19 54 5 06 78 1 00 26 40 Lots 5 and 6, bik 7, otherwise known as lots 5 and 6, bik 5, Long's Add, 7 19 54 5 08 78 1 00 26 40 lot 3,	lot 7	Town 7 North, of Range 11 West	of May, 1891, the lands described in said petition, and
	lot 14 4 10 90 2 83 44 1 00 15 17 lot 15 4 10 90 2 83 44 1 00 15 17 lot 16 4 10 90 2 83 44 1 00 15 17 lot 17 4 10 90 2 83 44 1 00 15 17 lot 17 4 10 90 2 83 44 1 00 15 17 lot 20 4 10 90 2 83 44 1 00 15 17 lot 20 4 10 90 2 83 44 1 00 15 17	bot 3. a.ong * Add, 7 19 54 508 78 100 26 40 bot 3. 8 5 55 146 22 100 8 23 lot 4. 8 5 55 146 22 100 8 26 lot 5. 8 5 55 146 22 100 8 26 lot 6. 8 5 55 146 22 100 8 26 lot 6. 8 5 55 146 22 100 8 26 lot 7. 8 5 55 146 22 100 8 26 lot 7. 8 5 56 146 22 100 8 26 lot 7. 9 116 2 90 45 100 15 51 lot 3. 9 5 56 146 22 100 8 26 lot 4. 9 5 56 146 22 100 8 26	Western Addition. lot 1	Boyd and Van Leenwen's 2d Addition to City of Grand Rapids. Town 7 North, of Range 11 West.	In the taxes, interest, and charges thereon, as deter- mined by said decree, at the County Treasurer's Office in the city of Grand Rapids, in said County of Kent.

æ

Freeze