



Hard and Soft wood logs wanted. The undersigned will pay the highest market price for all kinds of hard and soft wood logs, and will also do custom sawing at prices to suit the times.

KING, QUICK & KING.

Eimdale.

Chas. Kishn is hauting to the mill died Monday morning. It was thought winter Patents.

The G. A. R campfire at Frace's hall was well attended, Wednesday evening, was well attended, Wednesday evening, when the cold weather was considered. The program was interesting and the interest was good. It is more than probable that another will be held in about a month.

Mrs Mark Fleming, of this township, died Monday morning. It was thought winter Patents.

Bakers

HUCIS-Live
SHEED

SHEED

SHEED

SHEED

HOGS-Live
SHEED

SHEED

SHEED

Good to Onoice Dairy.

Elmost Connection of the interest was good. It is more than probable that another will be held in about a month.

Mrs Mark Fleming, of this township, died Monday morning. It was thought winter Patents.

Bakers

SCROFULA
BRONCHITIS
COUCHS
COU

COOD NOWS.

COOD N

13 Fountain St. - Grand Rapids, Mich.

Do You Want Boots or Shoes?

"The Old Reliable"

BOOT AND SHOE STORE.

Where you will always find the

Largest and Best Stock in Town

A. J. HOWK & SON,

Successors to Howk & Bostwick.

Comprising everything in the line of footwear.

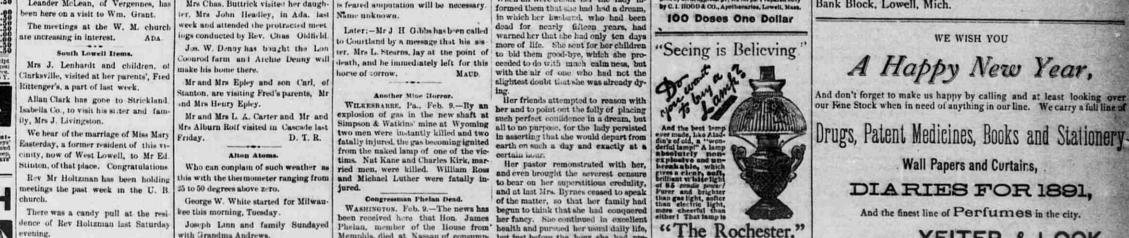
A Happy New Year,


Wall Papers and Curtains.

DIARIES FOR 1891,


And the finest line of Perfumes in the city.

YEITER & LOOK.









THE GREAT



LOWELL JOURNAL.

One Dollar a Year.

VOLUME XXVI.

Office in Train's Opera House Block.

LOWELL, MICHIGAN, WEDNESDAY, FEBRUARY 18, 1891.

Tried of Probibition.

CINCINNATI, Feb. 16.—Last night for the second time this winter a remarkably sudden paralysis of electric communication prevailed throughout the greater portion of the United States. The first symptoms were noticed yesterday aftersoon, when the increasing moisture in the atmosphere began to clog the telegraph and telephone wires in all directions. At 10 p. m, the trouble became inexplicably magnified, and for summing the many showns of next and the property of next property. The many showns are proposed in measures through some was injured by water.

Slatery, Tiernan Ribeas of-liorang, Murphy, O'Day

Blostery, Tiernan Ribeas of-liorang, Murphy, O'Day

Brooklyn-Terry, Levett, Caruthers, Hemming, Dely, Bushonz, Cark, Risalow, Fouts, Colliss, Pinkhey, Burso, O'Bries, Sainth, Wash, Risalow, Fouts, Clark, Risalo

ADMIRAL PORTER DEAD.

The Naval Hera Pa see Away Suddenly to Washington.

Washington.

Washington.

Washington.

Washington.

POPULATION BY COUNTIES.

Pigures Announced by the Cen us Bureau at Washington.

The Census Office announces the population of Michigan by counties as follows:

The Census Office announces the population of Michigan by counties as follows:

The Census Office announces the population of Michigan by counties as follows:

The Census Office announces the population of Michigan by counties as follows:

An important discovery. They act on golden discovery of medical science like the medicine for you sufferers from diseases of the skin or calp, liver or lungs—its chances is with every one, its season always, be cause it sims to purity the fountain of life—the blood—upon which all such diseases depend. The medicine is Dr. Pierc's Golden Medical Discovery.

The makers of it have enough confidence in it to cell it on trial. That its—you can be a life from your drugg st, and it it doesn't do what it's claimed to do. You can get your money back, every cent of so get your money back, every cent of the positive specific for all forms of the disease. B ind Bleeding, Reference public buildings were placed at half
In the Century of the Navy and the flags on the Whit House and on all other public buildings were placed at half
In the control of the members of the family were at home at the time of his death. Word

An important discovery: The act of the liver, stomach and bowels through the new your one was that may sound. It's a discovery: the liver, your one which is not a patent medicine for your discases of the liver, please of the skin or calp, liver or lungs—it shins to purity the fountain of lifer—the blood—upon which all such that the

AN AWFUL SCENE

THE WORLD'S FAR.

The WORLD'S FA

The find of process of the control o

Transact a General Banking Business.

every accommodation consistent with sound banking. WE SOLICIT YOUR BUSINESS.

INTEREST PAID ON TIME DEPOSITS.

That's what its makers call taking the LADIES HAVE TRIED IT.



5 Button Overshoes for .

Cuffs, per pair, ..... 4c

PENINSULAR STOVES AR RANGES,

MEAT MARKET. and many others, where the best and most complete line of Watches, Clocks, Jewelry and Silverware ever brought in this town is kept? Ah Yes! Why of course it is at

Poultry, and Game

Scientific, Classical, Music, Civil Engineering, Fine Art











Five Cents Per Copy

LOWELL - MICH.

A. J. BOWNE, DANIEL STRIKER, M. C. GRISWOOD, Love, Cherish and Protect

is part of the marriage contract. This individual hanging between HEAVEN AND EARTH,

he has not protected his wife's feet. She suffers every day with cold feet. This could be helped

The above is a sample of what our prices are on all STRICTLY WINTER GOODS.

ROBERTSON & SON. C. G. Stone & Son's Store. P. S.—These great reductions are on strictly winter goods.

What is more appropriate for a Birthday or wedding present, or for any gift, than a Young man, a present of an engagement ring or any nice piece of Jewelry will bring joy to the heart of your best girl, Jobbing of all kinds done on short or your mother or your sister or some other fellow's sister. Father, just remember the partner of your joys and sorrows, by making her a neat little present of a ring, a gold or silver thimble, a brooch, collar stud, earrings, or anything of that sort and see how much joy it will bring you both Has the boy got a watch? what do you suppose he would like better, ust try him on one. Do you know where to buy these things

H. A. SHERMAN'S.

A-T-T-E-N-D---THE WEST MICHIGAN

RUSINESS I NIVERSITY AND NORMAL GRAND RAPIDS, MICHIGAN.

Actual Business Shorthand and Typewriting AND TELEGRAPHY. IN OUR NORMAL DEPARTMENT WE HAVE A THOROUGH TEACHERS COURSE,

WE TEACH

AND ELOCUTION COURSES. We Board and Room our Students for \$2.50 per week. Expenses less here than anywhere else. Address A. E. YEREX, Pres.

> PISO'S CURE FOR BEST COUGH MEDICINE. Recommended by Physicians. Cures where all else fails. Pleasant and agreeable to the taste. Children take it without objection. Sold by all druggists. CONSUMPTION



PAIN PRO SCA SUPPIREGULA MENSTRUATION GREAT DANGER & SUFFERING WILL BE AVOIDED LOOK TO WOMAN MALEO FREE BRADFIELD REGULATOR CO. ATLANTA BA.

YEITER & LOOK Mitchell's Kidney Plasters

Business Cards. LOWELL JOURNAL AN OLD-TIME INDIAN TERROR. PURLIBERGE EVERT WEINTERDAT, AT
WEILL, KENT CO., MICH. Tears Terrorised the Settlers of Arizona.



**EMBROIDERIES** 

A balky black horse furnished amuse-

What kind of weather do you call by Church's Bank last Saturday. Job a Krasey Tea from 5 to 7 p. m. Friday.

at under his affliction, but he didn't have a balky horse, or his record wouldn't Women of grit, 5 cents; All things to

THE MICHIGAN CLUB. THE BANQUET.

The Brave Warrior Loses in His An Album =





pour his griefs. Even Cynthia's com-pany was denied him, for she was seated in the kitchen under her mother's watchful eye, taking slow, awkward

IN EFFECT

IME TABLE

SHERMAN IS DEAD.

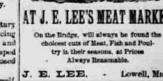
THE TABLE

MADE THE TABLE

MAD

The state of the s









### Cough-Cures

Are abundant; but the one best known for its extraordinary anodyne and expectorant qualities is Ayer's Cherry Pretoral. For nearly half a century this preparation has been in greater demand than any other remedy for colds, coughs, bronchitis, and putmonary compitaints in general. "I suffered for more than eight months from a severs cough accompanied with hemorrhage of the lungs and the expectoration of matter. The physicians gave me up, but my druggist prevailed on mo to try

### Ayer's Cherry Pectoral.

eams stouter and healthler than I have ever been before. I would suggest that the name of Ayer's Cherry Pectoral be changed to Elizir of Life, for it certainly saved my life. —F. J. Oliden, Saite, Buenes Ayres. —A few years ago I took a very bad cold, which settled on my lungs. I had night sweats, a racking cough, and great surement. My dector's medicine did me no good. I tried many remedies, but received no bene-fit; every pender of my recovery. I was advised to use Ayer's Cherry Pectoral, and, as a last resort, did so. From the first coss I obtained relief, and, after asing two bettles of it, was completely restored to

### Ayer's Cherry Pectoral,

Dr. J. C. AYER & CO., Lowell, Mass.

### USE DR. CRAIG'S ORIGINAL KIDNEY AND LIVER CURE

C. B. R. A.

THE CRAIG MEDICINE CO., PASSIAC, N. J.

So 1 by Yeiter & Look and Clark & Winega:

# HUMPKREYS

PECIFICS

Sichness, Sichness, Sichness, Sichness, Sichness, Christophen are Houle, Janker Houle, HUMPHREYS LIO STATE HATTIN

## CATARRH



Restores the Senses of Taste, Smell and Hearing.







Bowne Center. Archie Ross visited friends

Bunker's, Friday Eve., was splendid, the receipts being over ten dollars. Wren McDrarmid was in Grand Rap-

Miss Winnie Lee, of Lowell, sper last week with Bowne friends.

While Gennie Livingston was carry-ing a knife Sunday he fell and the knife blade struck him in the throat, naking an ugly wound

Miss Jennie Fernham is at home an has been visiting friends for nearly

A surprise by the young people of this vicinity occurred at the home of C. S. English on Wednesday last, many guests being present. Wm. Graham and wife

ricinity on Saturday. Foster Bros. have cut 60,0 mber the past 20 days.

Job Cheesebrough was in town day and bought \$150 worth of logs. Miss Jennie Farnham returned Grand Rapids on Monday.

It is expected that Freeport have a clothing store.

About 125 couples took part in Gen Perkins' masquerade ball in Music Hall last Saturday evening. Dr. Sayles' little daughter Lalu een seriously ill the past few days with

lung tever, but is convalescing. Alva J. Cowles has been allowed

A large majority of the people effort should be made to try and carry

Old papers 35 cents per 100, at this

The Jiterary society meeting at Alburr Rolf's was a very pleasant affair, there being about 60 present. Next meeting at Mrs T. B. Hastings', Feb. 28, '91.

Frank Jones, of Kalamazoo, is takin vacation, visiting his parents and

Jno. Engles is in Buffalo, N. Y., on A. Aungst, of Allegan, has rented the Bunce farm, and will take p

Last Sunday (Feb. 8th) was Geor Batey's 57th birthday. He enjoyed s very pleasant day with friends. Mr and Mrs Fred Hodges visited with

friends at Grand Rapids last week. Chapel Chat. Meetings still continue at the church. Sunday morning Rev. A. N. Hudson preached a good sermon and C. L. Clinton filled the pulpit in the even-

Mrs Rennells, of South Grattan, is vis iting her daughter, Mrs Gray, Miss Laura Swan is very dangero sick with typhoid fever.

Mrs Edgar Courtright, who has been

Diphtheria patients in the eastern par of town are all getting better. Mrs Church and daughter and M

and Mrs Fish, of Coral, Montcalm Co. have been visiting friends here. ADa. Look at the label on your paper and i

South Lowell Items. Mrs John Christie was called to home of her daughter, Mrs H. Getty.

Mr Chas, Yeiter and family visited Fred J. Layer has recovered so far as

ELY'S CREAM BALM

Cleanses the Nasal Passages Al.

Wisner Bros. have put in a new set of Feed Rolls and are now prepared to do gainding for all who come.

J. I. Weekes began last week sawing wood for H. Ford, and finished with

A particle is applied into each nestril and is agreeable. Price 50c. at Druggists or by mall. ELY BROTHERS 56 Warrer St., The Blue birds, Phebe birds and Robins are here; don't that look spring like.

C. Porter is on the sick list. E. J. Mosher's broken arm is doing as

with the tormer's daughter, Mrs Jno

Richard Buxton was called to Ode mother.

Ben Keller and wife spent Sund afternoon with the latter's brother, Braendle and wife, of Freeport.

Etta and Otto Zelner spent Sunday with Frank and Minnie Gosch, of Free-Charles and Jennie Livingston spent Saturday evening and Sunday friends of Campbell.

Mr and Mrs Wallace Darby, of East Campbell, spent Thursday at Wm. Gias-Ada Items. James Burns, from Chicago, is

ere visiting her many cousins and Asa Denison and wife, from Gr Rapids, are visiting E1. Clements. Georgie Headley, who has been spend ing several weeks at Big Rapids, return

Miss Angie Smith, from Sparta,

uiting his parents.

home last Saturday. Mr. Lester, our dry goods merc The ladies of the M. E church gave a Valentine Social last Friday evening. It was largely attended and a good time

Grand Rapids on business last Monday. John Bradfield and wifespent Sunday with his sister, Mrs Happy Landen. A surprise party was given Fred Crampton at his home last Frid ay night, by a number of his young friends. The

Rev. Mr Sivter, who has recently noved here from Coopersville, is holding Et. Bradfield and family are moving

on a farm out near Datton North Alto. The spring pirds-robins-n this vicinity on the 12th. Vanderlip and Lewis put up

Will Chapin and family, of Alto, move their household goods to lake View to make that place their future

Mrs Hinyon, who has been serious?

Mark Warner is at his old trade, she Mrs Maud Warner and sister, Mable

Mrs Franc Beboock, of Wash being 9 converts up to Friday night There were only six Michigan mur-ders reported in last week's JOURNAL.

We should propose lynch law instead of pardons for the assassins. George Needham, wife and son Henry

Sundayed with their daughter, Nin udden wedding of John Carlisle, of Grand Rapids, to Miss Anna Branna of Alto. She went on a supposed vis

to the city and was married on Satur-Could heart desire more lovely Feb ruary weather than the past week. Shimmering moonlight suggested the enchantment of "Arabisn nights."

Arthur Howard is making an extend-

The next social of the Ladies Aid Society will be held with Mrs Henry following communication, signed by Green the last Friday evening in Feb. ruary. Come one and all, for this is a and send it to you with a request that apital place for social enjoyment.

J. H. Gibbs reached his sister's bedside. whether it is the action of the Associa-Mrs L. Stearns, shortly before she passtion or simply the personal efforts of the ed away. Tuesday night he received a dispatch that the boiler of the engine in his mills at Edmore had turst, wreckdispatch that the boiler of the engine in his mills at Edmore had turst, wrecking the machinery and part of the building. Wedneeday he saw the remains of his sister placed in the city of the dead. Thursday Mr and Mrs G. returned to Edmore, having passed through a series of afflictions that must try the bravest of hearts.

During the absence of Mr and Mrs W.

S. Fuller Feb. 13 some one unknown.

"And the mountains labored and signers:

"Resolved, That we, the undersigned "Resolved, That we, the undersigned through Into Industry of Atton P. of I. No. 1398, do hereby express our extreme disgust and contempt of Geo. H. Goding the will be allowed a series of afflictions that must try the bravest of hearts.

During the absence of Mr and Mrs W.

S. Fuller Feb. 13 some one unknown.

"And the mountains labored and in the Grange that he does should set a better example.

Mrs Carrier Porters, Sec.

bravest of hearts.

During the absence of Mr and Mrs W.

S. Fuller Feb. 13 some one unknown tore off the window screen, pried up the sash, thus gaining entrance to the house, then they proceeded to search in every box, bareau drawer, and corner—pressumably for money—as Mr Fuller had quite a sum paid in. But this dear old father had carried his money to Belding and there purchased a lovely dress for they have been at work on this for they have been at the expressions of the nervous in sympathy with difficulties of non-n-ring the would be thief was neatly fooled.

R. A. Weekes attended the Farmer's Institute at Codes Sevices Web 201.

Institute at Cedar Springs Feb. 12-13. greatly enjoying the "feast of reason and flow of soul." The Coramittee, through C. C. Bicknell, had invited Mrs. M. A. Lessiter to have a paper for this ession, with liberty to choose her own subject. Her brother-Mr W.-read her paper: "The Model Farmer's of thanks for same, also words of sym-

Frank Ramsdell's cart and part of the the woods south of Howard. The horse be in a hurry, but to sit down, which I

Rev. Father Crumbey was called north called to order. They came to me for the pass word and I gave it just as the brother, feeting his loss very deeply. It this can be any comfort in the hour of sorrow, Father C. has the tender sympathies and high esteem of this entire community, because his daily walk as a living exemplification of his profession.

They came to me for cases it wear away. 'Oh it will wear away,' but in most cases it wears them away. Could they be induced to try the successful mediance of the for home immediately after. I did on a positive guarantee to cure, they would immediately see the excellent effect after taking the first dose. Price 50c. and \$1. Trial size free. At all druggists

Mesers Wright and Johnson, of Greenday and said some of his fat cattle and ther stock were exceedingly fine. MAUD.

TOO LATE FOR LAST WEEK.

of them. One thing is certain, I never was guilty of easting my vote in the

Mr. Milliman arrived from Palmyra, Y., last Friday. He was four days a the route, with two cars of goods and aturday, and the next meeting is at out the night they elected officers. In so Boston in four weeks. Let all the regard to that I wish to say that out of The ship timber which Mr. Morris has known that all the votes they had the

archased is being drawn to Clarksville. might they elected officers was 21, that's The jury did not agree on S. W. the way it is booming. There seems t and Barry Insurance Co., but a majority are determined to rule or ruin and they were in favor of Towi's recovering, as are about the only ones that remain, the

Again the wedding bells ring, bring-

seaven bless them, is our prayer. Born, Feb. 2, to Mr and Mrs Ed. Kill, Alton, Feb. 10, 1891. son. Usual weight. John McIntyre is going to move into

was not guilty.

Floods in Alabama.

it be published, together with my reply to the same. There is nothing to show

so they thought they would turn their attention to someone else.

Now what are the facts in the case? They seem to be so disgusted that they forget what my conduct was, and as it might look to those ignorant of the facts that I committed some very grave of tense, the facts are these: "The Satur day following was to be the annual than Hood's Sarsaparola. As day following was to be the annual to answered the than Hood's Sarsar meeting of the Grange Council, and I purifier it is unequ wished to see some of the memoers of our Grange in regard to paying Council dues, as I did not want to take the re-sponsibility all on myself; and knowing they would be there, went in to see they would be there, went in to see

Scrofula

Is the most sactent and nost general of all diseases. Scarcely a family is entirely free from it, while thousands everywhere are its suffering shaves. Hood's Sarsapartilla has had remarkable success in curing every form

The Worst Type. The Worst Type.

"My son was afflicted with the worst type of scrottla, and on the recommendation of my druggist I gave him Hood's Sarsaparilla. Today he is sound and well, notwillstanding it was said there was not enough medicine in Hillinois to effect a cure." J. Christian, Hilpolis, III.

Be sure to get

Hood's

disgust.
Now Mr Editor, I can assure you that 100 Doses One Dollar this never would have appeared in the JOURNAL if they had not first opened

GEO. H. GODFREY.

standing in the Grange, and that too by

Grange to defraud the Grange out of

what honestly belonged to it and put it

Now Mr Editor, I do not wish to say

one word against any other Association

Alton Association. I read not long ago

Arthur Howard is making an extended visit with Newaygo Co. relatives.

To Mr and Mrs George Barnes, a daughter. Mrs B. in very low and fatal results are feared.

C. M. Slayton has rented his farm, and will now "rejuvenate" the family mansion. He has also reserved 20 acres of land to exercise his farming properative upon.

Eage Hall is building a new tenant house. Mrs. H. will not have to cook for hired men so can find a little needed recreation playing her new organ.

Our young friends thought they would enjoy a "select party" at the Center. There were five ladies to select party" at the Center. There were five ladies to select party

At the bottom of the deed are the names of several Indian chiefs who signed the document.

Another deed from the Indians is to

HE TOLD THE TR UTH I was troubled with Liver Complaint for years, and suffered terribly. Lake, the druggist, advised me to take Sulphar Butters I took three bottles and now I am a well man.—L Fenner, Waterbury. It is said that insanity and nervous

In my opinion the thing was gotten up for the sole purpose to try to hurt my members of the Grange (who are also P. of I.), for the simple reason that the Master's office did not go to some other person instead of myself, but I thrak my standing in the Grange is eque. To any

Sarsaparilla

Seeing is Believing



"The Rochester."





Robber Shous culon were unconfectably tight,

AT EETAIL BY A. J. HOWK & SCN. DEALERS IN BOOTS and SHOES



### A. R. HENDRIX, PLUMBER

Steam & Hot Water Heaters Steam Fitting and Pump Repairing, ARTIFICIAL STONE WALKS, FLAGGING, ETC Any persons intending to lay walks, curbstones, or anything of that sort, will find it to their interest to get my prices (3" All work at Lowest Living Rates, and Satisfaction guaranteed.

## Geo. D. Herrick & Co., Pianos, Organs

and Musical Merchandise.

13 FOUNTAIN ST., Hartman Hall Block. - Grand Rapids, Mich.

The Leading Musical House of Western Michigan. STEINWAY & SONS.

HALLET & DAVIS. AND EVERETT PIANOS. ESTEY,

HAINES BROS.,

STORY & CLARK, AND WILCOX & WHITE ORGANS STATE AGENTS FOR THE CELEBRATED

KRAKAUER PIANOS.

One of the Finest Toned and Most Durable Pianos on the Market 13 Fountain St. - Grand Rapids, Mich.

Do You Want Boots or Shoes

You can get them at "The Old Reliable" BOOT AND SHOE STORE.

Where you will always find the

Largest and Best Stock in Town Comprising everything in the line of footwear,

A. J. HOWK & SON.

Successors to Howk & Bostwick. Bank Block, Lowell, Mich.

A Happy New Year,

And don't forget to make us happy by calling and at least looking over our Fene Stock when in need of anything in our line. We carry a full line of Drugs, Patent Medicines, Books and Stationery

> Wall Papers and Curtains, DIARIES FOR 1891

> > YEITER & LOOK.

And the finest line of Perfumes in the city.





"ADMESIVE COUNTERS."

CURIDDY

O'R HAME IS ON THE BOTTOM OF EVERY SHOP

A. J. Howk & Son

PECKHAM'S THE CHILDREN'S MEDICINE.

MICH Barte, or 6 butter forts, thean Solid Estrate

1. M. LOOSE RED CLOVER CO. FIFTY DOSES I CENTS.

Mutual.

Elmer Brooks—who was called from the Edmore school by the death of his grandfather—L. Brooks, has returned to resume his studies there.

The Valentine party given at the Hall last Saturday evening was well attended and all seemed to enjoy it.

The P. of I, have changed their meetings to Saturday evening, instead of Thursday, as heretofore.

Mrs Ayers and Mrs Mark Hull and son, from Keene, visited the Covert's here last week.

Walter Higgins, from Keene, visited at S. D. Godfrey's last Saturday and at tended the Valentine party in the evening.

R. Huckleberry has gone to visit friends at Plerson.

The Alton school will close next Friday.

Hard and Soft wood logs wanted.

The undereigned will pay the highest market price for all kinds of hard and soft wood logs, affew uil also do customer was home and soft wood logs, affew uil also do customer was home and soft wood logs, affew uil also do customer was home and soft wood logs, affew uil also do customer was home and soft wood logs, affew uil also do customer was home and soft wood logs, affew uil also do customer was home and soft wood logs, affew uil also do customer was home and soft wood logs, affew uil also do customer was home and soft wood logs, affew uil also do customer was home and soft wood logs, affew uil also do customer was home and soft wood logs, affew uil also do customer electromer was home and soft wood logs, affew uil also do customer electromer was home and soft wood logs, affew uil also do customer electromer was home and soft wood logs, affew uil also do customer electromer electromer was home and soft wood logs, affew uil also do customer electromer elec BOTT'S CONSUMPTION
The Alton school will close next Friday.

SCOTT'S CONSUMPTION
The Alton school will close next Friday.

Mary Brook of the Stanford of the subject of the

wished to see some of the members of live them, and stayed longer than I would, a trust. harness were found by hunters near upon invitation of the lamdent not to

did and was there when the meeting was

ing sweet music to our ear. Wednes-day, Feb. 4. 1891, at Mr Stinton's, Ed. fire on me, but I hope they will be satis-Stinton and Miss Mary Easterday were united in matrimony. We are sure Ed. has won a prize in securing one of West of the same sort. My advice to them Lowell's fairest daughtors. They received quite a number of beautiful presents. This young couple start out in the whole community and every meeting with the best wishes of all. May heaven bless them, is our prayer.

# THE LOWELL TOTIONAL

AUDITOR GENERAL'S OFFICE,  Lansing, Mich., December 31, 1890.  Notice is hereby given that certain lands situated in the country of Kent bid off to the State for taxes of 1897 and previous years, and described in System of Sys	ND RAPIDS.
Lansing, Mich., December 3i, 1890. \ Notice is hereby given that certain lands situated in the country of Kent bid off to the State for taxes of 1897 and previous years, and described in the country of Kent bid off to the State for taxes of 1897 and previous years, and described in the country of Kent bid off to the State for taxes of 1897 and previous years, and described in the country of Kent bid off to the State for taxes of 1897 and previous years, and described in the country of Kent bid off to the State for taxes of 1897 and previous years, and described in the country of Kent bid off to the State for taxes of 1897 and previous years, and described in the country of Kent bid off to the State for taxes of 1897 and previous years, and described in the country of Kent bid off to the State for taxes of 1897 and previous years, and described in the country of Kent bid off to the State for taxes of 1897 and previous years, and described in the country of Kent bid off to the State for taxes of 1897 and previous years, and described in the country of Kent bid off to the State for taxes of 1897 and previous years, and described in the country of Kent bid off to the State for taxes of 1897 and previous years, and described in the country of Kent bid off to the State for taxes of 1897 and taxes and taxes are taxed in the country of Kent bid off to the State for taxes of 1897 and taxed in the country of Kent bid off to the State for taxes of 1897 and 1997 and	f Range 12 West.
A piece of land bounded e by Baker's land, n by said l' acres being 20 rods in length e and w by 12   and at 180 % of a w 12	faxes. Interest. Sollect'n Fee. Charges.
public auction, by said Treasurer at the county seat, of same 34 30 3 21 83 13 1 00 5 17 Fulton st. 29 2 + 11 40 2 96 46 1 00 15 82 Com at the intersection of the nine of sec 12 with the fit to n line of Veto st, the	com at the n w cor of Indi- g thence n 100 ft, w parallel ne of blk 31, Shepard's ad- ly, thence s on said line 100
place designated for the annual tax sales, if not previously redeemed or canceled according to law.  Sald statements contain a full description of each acres of iot 1.35 40 443 114 18 100 675  Sald statements contain a full description of each acres of iot 1.35 40 39 1 10 1 6 100 678  A piece of land on w y be Young's land, a by Yandyne's.  Sald statements contain a full description of each acres of iot 1.35 40 39 1 10 1 6 100 678  A piece of land on w y of a w X ocm 14 rods w of ne erly along the willne of said R. R. to beginning.	ence e 898 ft to beginning, 8 07 \$2 09 \$6 32 \$1 00 \$11 48 and 5 links and 20 chs e of nce s 2½ chs, w 5½ chs, n e ville ave, 2 chs 69 links, e 4
at the office of the County Pressurer after they are say 1	3 00 13 79 2 12 1 00 69 91
by law.  HENRY H. APLIN, Additor General.  Town 5 North, of Range 10 West.  Maching General.  Town 5 North, of Range 10 West.  Additor General.  Town 5 North, of Range 10 West.  Town 5 North, of Range 10 West.  Maching General.  Town 5 North, of Range 10 West.  Town 5 North, of Range 10 West.  Maching General.  Town 5 North, of Range 10 West.  All North Maching General.  Town 5 North, of Range 10 West.  Town 5 North, of Range 10 West.	Ing. 9 75 10 33 1 59 1 00 52 67 Addition.
ne % of s w %14 40 5 20 1 35 21 100 7 76  All the land between the river and A. C. Begerow's  STATE OF MICHIGAN.  Note of s w %14 40 5 20 1 35 21 100 7 76  All the land between the river and A. C. Begerow's  land not the highway in sw core of rs w %  A plece of land on by Bend's Late a by Multis land  Note of s w %14 40 5 20 1 35 21 100 7 76  A plece of land on by Bend's Late a by Multis land  Note of s w %14 40 5 20 1 35 21 100 7 76  A plece of land on by Bend's Late a by Multis land  Note of s w %14 40 5 20 1 35 21 100 7 76  A plece of land on by Bend's Late a by Multis land  Note of s w %14 40 5 20 1 35 21 100 7 76  A plece of land on by Bend's Late a by Multis land  Note of s w %14 40 5 20 1 35 21 100 7 76  A plece of land on by Bend's Late a by Multis land  Note of s w %14 40 5 20 1 35 21 100 7 76  A plece of land on by Bend's Late a by Multis land  Note of s w %14 40 5 20 1 35 21 100 7 76  A plece of land on by Bend's Late a by Multis land  Note of s w %14 40 5 20 1 35 21 100 7 76  A plece of land on by Bend's Late a by Multis land  Note of s w %14 40 5 20 1 35 21 100 7 76  A plece of land on by Bend's Late a by Multis land  Note of s w %14 40 5 20 1 35 21 100 7 76  A plece of land on by Bend's Late a by Multis land  Note of s w %14 40 5 20 1 30 21 00 21 02  Note of s w %14 40 5 20 1 30 21 00 21 02  Note of s w %14 40 5 20 1 30 21 00 21 02  Note of s w %14 40 5 20 1 30 21 00 21 02  Note of s w %14 40 5 20 1 30 21 00 21 02  Note of s w %14 40 5 20 1 30 21 00 21 02  Note of s w %14 40 5 20 1 30 21 00 21 02  Note of s w %14 40 5 20 1 30 21 00 21 02  Note of s w %14 40 5 20 1 30 21 00 21 02  Note of s w %14 40 5 20 1 30 21 00 21 02  Note of s w %14 40 5 20 1 30 21 00 21 02  Note of s w %14 40 5 20 1 30 21 00 21 02  Note of s w %14 40 5 20 1 30 21 00 21 02  Note of s w %14 40 5 20 1 00 21 02  Note of s w %14 40 10 21 02  Note of s w %14 40 10 21 02  Note of s w %14 40 10 21 02  Note of s w %14 40 10 21 02  Note of s w %	9 47 2 46 38 1 00 13 31
The petition of Henry H. Aplin, Auditor General of cor of wfr of 18 50 154 40 06 100 300 lot 48	5 46 1 42 22 1 00 8 10 5 46 1 42 22 1 00 8 10 6 83 1 78 27 1 00 2 88 2 73 71 11 1 00 4 55
"Schedule A," contains a description of all lands in said county of Kent upon which taxes were assessed for the years mentioned therein, and which sylver returned as delignment for non-navment of of read and a point on the sec line of sec 21, which is 36  A piece of land com 38 rods a and 39 rods and 14 links sof 18, no 15, time of said sec 400 ft. if 10 to 10 to 118	2 78 71 11 1 00 4 55 5 46 1 42 22 1 00 8 10 n's Subdivision. 4 18 1 09 17 1 00 6 44
computed thereon to the time fixed for sale, and collection fee as provided by law, and the cost of adver-	9 77 2 55 39 1 00 13 71
cels of land.  Your petitioner further shows to the Court that said lands were returned to the Auditor General as delinated by the control of said taxes for said years respectively, and that said delinquent returns were with the first day of July, 1889.  1889 940 244 38 100 13 22 188 0 13 22 189 189 189 189 189 189 189 189 189 189	25. 11 00 1 60 1 00 22 18 25 1
Total Petatroner further shows and avers that the n w x of n e x 23 40 49 123 20 100 7 45 All of w x of n w x e of Rogne river, taxes, interest, collection fee, costs of advertising and sw x of n e x 23 40 11 35 2 98 45 100 15 30 100 11 30 Bradford's	94 38 33 19 8 18 1 00 266 95 8 Addition. 4 18 1 09 17 1 00 6 44
Town 7 North, of Range 12 West, 10 25 35 40 4 62 1 21 18 1 00 7 01 lot 23 10 25 279 72 11 1 00 4 52 Town 7 North, of Range 12 West, 10 25 35 40 4 62 1 21 18 1 00 7 01 lot 23 10 25 35 40 4 62 1 21 18 1 00 7 01 lot 25 10 25 40 4 62 1 21 18 1 00 7 01 lot 25 10 25 40 4 62 1 21 18 1 00 7 01 lot 25 10 25 40 4 62 1 21 18 1 00 7 01 lot 25 10 25 40 4 62 1 21 18 1 00 7 01 lot 25 10 25 40 4 62 1 21 18 1 00 7 01 lot 25 10 25 40 4 62 1 21 18 1 00 7 01 lot 25 10 25 40 4 62 1 21 18 1 00 7 01 lot 25 10 25 40 4 62 1 21 18 1 00 7 01 lot 25 10 25 40 4 62 1 21 18 1 00 7 01 lot 25 10 25 40 4 62 1 21 18 1 00 7 01 lot 25 10 25 40 4 62 1 21 18 1 00 25 40 4 62 1 21 18 1 00 10	1 40 36 06 1 00 2 82 16 75 4 36 67 1 00 22 78 2 79 73 11 1 00 4 63 2 79 73 11 1 00 4 63 2 8 Subdivision.
atter their rectum to the Auditor General, and the same being now A piece of land com. at ne cor. n will a running stolend the same being now A piece of land com. at ne cor. n will a running stolend or same being now A piece of land com. at ne cor. n will a running stolend or same being now A piece of land com. at ne cor. n will a running stolend or same being now A piece of land com. at ne cor. n will a running stolend or same being now A piece of land com. at ne cor. n will a running stolend or same being now A piece of land com. at ne cor. n will be road so will be same being now A piece of land com. at ne cor. n will be road so when the road so will be road	4 66 11 60 1 79 1 00 59 05 ll's Subdivision.
collection fee, cost of advertising, and other expenses of sale, as computed and extended in said schedule.	15 90 4 14 64 1 00 21 68
personal service of subpens in each case where such deeded to J. M. Landers, service is actually made as provided in Sec. 53 of Act service is actually made as provided in Sec. 54 of Act service is actually made as provided in Sec. 54 of Act service is actually made as provided in Sec. 54 of Act service is actually made as provided in Sec.	2 65 69 11 1 00 4 45 2 65 69 11 1 00 4 45
each of said parcels of land may be sold for the neof x n w x. 18 40 4 20 1 12 17 100 6 55 n w x of n w x amounts due thereon as provided by law, to pay the lien as aforesaid.  And your petitioner will ever pray, etc.  And your petitioner will ever pray, etc.  A plece of land com. 55 rods s from n e cor of s e x. n w x	2 65 69 11 1 00 4 45 2 d Addition.
Npt of se x of se x.  SCHEDULE A.  Npt of se x of se x.  SCHEDULE A.	53 00 13 79 2 12 1 00 69 91 15 90 4 14 64 1 00 21 68
1887.  21 49 8 61 2 23 34 100 12 18	3 25 3 44 53 1 00 18 22 'ralick's Subdivision. 24 55 6 38 98 1 00 32 91
N wf	ert's Subdivision, Lot 8. 6 92 1 80 28 1 00 10 00 68 17 03 1 00 1 88 and Pierce Sub. of Lot 16.
Town 9 North, of Range 11 West.    New York   18   18   100   609   18   18   100   609   18   18   100   609   18   18   100   609   18   18   100   18   18   100   18   18	6 37 4 25 65 1 00 22 27 0 90 2 83 44 1 00 15 17 erkin's Sub. of Lot 1. 4 55 6 38 98 1 00 32 91
s N of n ¼ of w % of n w ½ 12 19 25 12 37 4 70 49 1 00 18 56 n ¼ of n w ½ 12 80 28 02 7 28 1 12 1 00 37 42 e ¼ of n w ½ 6 80 5 53 1 44 22 1 00 8 19 n e ½ e ¼ of n w ½ 10 80 5 53 1 44 22 1 00 8 19 n e ½ e ¼ of n w ½ 10 80 6 04 1 58 24 1 00 8 26 site on n e cor 1 9 159 39 54 10 27 1 58 1 00 52 39 Caulfield's	Subdivision. 7 95 2 07 32 1 00 11 34 's Addition.
016	4 10 1 07 16 1 00 6 33
101 12	7 31 7 10 1 09 1 00 35 50 s' Partition Plat. at a point where n line of the of D., G. H. and M. R. R.
Town 5 North, of Range 9 West.  18 91 23 04 100 2 18 25 05 109 28 04 100 2 41 se x of sw x 12 40 2 57 74 11 1 00 4 72 grounds, thence e along 1 grist mill lot 29 5 98 26 04 100 2 28 thence running in a boutherly direction 113 ft, w 40	nce s 31 ft, thence w 140 ft
Se X less 50 acres, being 67 rods e and w, and 119 rds A piece of land com 9 rods e of a point opposite e X sw X of se X32 40 6 61 1 57 24 1 00 8 82 n e X of sw X13 40 2 30 59 09 1 00 3 98 n e X of sw X13 40 2 30 59 09 1 00 3 98 n e X of sw X13 40 2 30 59 09 1 00 3 98 n e X of sw X13 40 2 30 59 09 1 00 3 98 n e X of sw X13 40 1 90 49 08 1 00 3 47 n m w X of sw X13 40 1 90 49 08 1 00 3 47 n m w X of sw X13 40 1 90 49 08 1 00 3 47 n m w X of sw X13 40 1 90 49 08 1 00 3 47 n m w X of sw X13 40 1 1 1 1 1 1 1 1 1 1 1 1 1 1 1 1 1 1	platted Addition, 21 53 5 59 86 1 00 28 98 olford's Addition.
land.  8 38 10 10 2 64 40 1 00 14 14 of sec 18, on w side of said R R, running w 125 ft, s 16 se 1/2 of s w 1/2. 22 11 72 3 05 47 1 00 16 24 se 1/2 of s w 1/2. 10 16 24 rods, e 10 rods to R R line, n to beginning.  Town 7 North, Range 9 West.  1 10 1 5 25 8 43 1 00 15 12 se 1/2 of n 1/2 of	
Fred Hooper's land 24 50 37 09 01 100 147 n 10 16 36 07 100 340 less 7% acres 24 50 37 09 01 100 147 n 10 16 36 07 100 16 36 by J. Dines. 128 32 50 223 59 09 100 391 n 2 46 64 10 100 420 n 110 ft. of lot 44	2 17 3 16 49 1 00 16 82 3 52 3 51 54 1 00 18 57
10t 8 of 24 42 10 1 10t 9 of 24 88 90 66 35 17 25 2 65 1 00 87 25 10 10 27 20 2 19 58 09 1 00 3 86 27 27 20 2 19 58 09 1 00 3 86 27 27 20 2 19 58 09 1 00 3 86 27 27 20 2 19 58 09 1 00 3 86 27 27 20 2 19 58 09 1 00 3 86 27 27 20 2 19 58 09 1 00 3 86 2 27 30 2 10 11 31 ne x of 24 100 8 25 2 22 34 1 00 12 11 ex of lot 6 3 10 12 11 lot 8 10	6 98 1 81 28 1 00 10 07 6 98 1 81 28 1 00 10 07 6 98 1 81 28 1 00 10 07 6 98 1 81 28 1 00 10 07 35 50 9 23 1 42 1 00 47 15
5 20 1 20 32 05 100 2 57 e 4 of n w 4 of se k of sw 4 81 40 7 92 2 07 32 100 11 21 se k of	2 73 71 11 1 00 4 55 27 31 7 10 1 09 1 00 36 50 32 77 8 52 1 31 1 00 43 60 32 77 8 52 1 31 1 00 43 60
101 407	1 87 36 05 1 00 2 78 2 73 71 11 1 00 4 55 5 46 1 42 22 1 00 8 10 8 19 2 13 33 1 00 11 65
15 154 19 04 4 95 75 1 00 95 75 1 00 100 100 100 100 100 100 100 100 1	8 37 2 17 33 1 00 11 87
ne 1 23 10 79 20 03 1 00 2 02 Intersection of Plainfield road with s boundary line se 1 of se 1 24 40 3 39 88 14 1 00 5 41 of n 1 6 5 40 of n 1 6 5 6 7 10 1 00 4 32 lots 1 and 1 2 83 10 of n 1 6 5 6 7 10 1 00 4 32 lots 1 and 1 2 83 10 of n 1 6 5 6 7 10 1 00 4 32 lots 1 and 1 2 83 10 of n 1 6 7 1 00 6 35 lots 3 and 4	4 18 1 09 17 1 00 6 44 4 18 1 09 17 1 00 6 44 4 18 1 09 17 1 00 6 44 4 18 1 09 17 1 00 6 44
W 3 01 8 W 4 01	2 09 54 08 1 00 3 71 s Addition.
Town 10 North, of Range 9 West.  18 6 25 162 25 100 9 12  18 6 25 162 2	3 00 13 79 2 12 1 00 69 91
Town 10 North, of Range 9 West.  Town 10 North, of Range 12 West.  18 6 25 162 25 100 9 12  8 6 25 162 25 100 9 12  18 6 25 162 25 100 9 12  18 6 25 163 25 100 12 50  18 6 25 163 25 100 9 12  25 7 Town 7 North, of Range 12 West.  Land beginning 15 rods e from s w cor of e ½ of s w ¼, of lots 1 and 2 .19  18 6 ½ of ne ¼ o	10 60 2 76 42 1 00 14 78
Town 10 North, of Range 9 West.  18 6 2 5 162 25 100 9 12  18 6 25 162 25 100 9 12  18 6 25 162 25 100 9 12  2 6 3 6 1 00 12 60  18 6 25 162 25 100 9 12  2 6 3 6 1 00 12 60  18 6 25 162 25 100 9 12  2 6 3 6 1 00 12 60  18 6 25 162 25 100 9 12  2 6 3 6 1 00 12 60  2 7 70  3 8 8 4 5 6 8 1 33 21 100 7 70  3 8 8 4 5 6 8 1 33 21 100 7 70  3 8 8 4 5 6 8 1 33 21 100 7 70  3 8 8 4 5 6 8 1 33 21 100 7 70  3 8 8 4 5 6 8 1 43 22 100 8 13  8 8 8 1 6 8 1 8 2 1 00 8 13  8 8 8 1 6 8 1 8 2 1 00 8 13  8 8 8 1 8 1 8 8 1 8 1 8 8 1 8 1 8 8 1 8	15 90 4 14 64 1 00 14 78 15 90 4 14 64 1 00 21 68 13 25 3 44 53 1 00 18 22 5 30 1 38 21 1 00 7 89 7 95 2 07 32 1 00 11 34 Addition.
Town 10 North, of Range 9 West.  Town 10 North, of Range 12 West.  Land beginning 16 rods of from w cor of e % of sw % of 1 to beginning, funning thence wide fisc 1 and 1 to place of beginning, funning well of the beginning, for the Chicago and W.  Town 10 North, of Range 12 West.  Town 10 North, of Range 12 West.  Town 10 North, of Range 12 West.  Land dening 16 rods of from w cor of e % of sw % of 1 to beginning, funning the west of 10 rods of \$\frac{1}{2}\$ ft to beginning, funning the west of the derivative beginning, for 1 to begi	15 90 4 14 64 1 00 14 78 15 90 4 14 64 1 00 21 68 13 25 3 44 53 1 00 18 22 5 30 1 38 21 1 00 7 89 7 95 2 07 32 1 00 11 34 Addition. 10 90 2 83 44 1 00 15 17

CITY OF GRAND RAPIDS.  Grove and Brewer's North St. Addition.	CITY OF GRAND RAPIDS.  Joseph Penny's Addition.	CITY OF GRAND RAPIDS. Tanner Taylor's Addition.	VILLAGE OF GRANDVILLE.  Western Addition.	Boynton and Judd's Lake Addition. Town 7 North, of Range 11 West. Judd's Sub. of lots 1, 13, 14, 15, 22 and 23.
Land beginning 421 ft n from the n line of Myrtle at running thence n on w line of Alpine ave 48% ft and extending w of uniform width 139 ft.	lot 11 5 4 10 1 07 16 1 00 6 88	lot 6 9 5 58 1 46 22 1 00 8 28	101 10 60 98 60 60 60 10 100 149 101 10 60 98 60 60 10 100 100 100 100 100 100 100 10	Block.  Am't of Taxes.  Interest.  Collect'n Free. Charges.
Hogeboom's Addition. lots 1 and 7	lot 13.     5     6 82     1 78     27     1 00     9 87       lot 17.     5     6 82     1 78     27     1 00     9 87       lot 18.     5     6 82     1 78     27     1 00     9 87       lot 19.     5     6 82     1 78     27     1 00     9 87       lot 20.     5     6 82     1 78     27     1 00     9 87       lot 1     6     6 82     1 78     27     1 00     9 87	10t 8	VILLAGE OF KENT CIT 16 21 4 21 65 1 00 22 07	lots 44, 45, 46, 47, 48 and 49
Holbrook's Addition.  lot 7 except n 42 ft and s ½ of lot 8 1 17 99 4 68 72 1 00 24 39 66 ft n and s by 132 ft e and w front on w line Charles st com at s e cor blk 2. Southwick's addition, va- cated, 9 17 73 46 71 100 24 05 55 ft n and s by 132 ft e and w com s w cor blk 1		lot 8	Land com 4 rods e of n end of Horatio st on e line, n 10 rods, e 16% ft, s 10 rods, w to beginning, 21 06 01 1 00 1 28  Town 6 North, of Range 9 West.	S. A. Brown's Subdivision.  Town 6 North, of Range 12 West.  lot 9
Cated, 9 17 1 10 25 05 55 ft n and s by 132 ft e and w, com s w cor blk 1 Southwick's add 10 13 64 3 54 55 1 00 18 73 99 ft n and s by 132 ft e and w, com at se cor blk 1 Southwick's add 10 24 55 6 38 98 1 00 32 91 A piece of land com at a point 16 ft s and 100 ft e of s w cor of blk 2, thence running e 32 ft, thence s 50 ft, thence w 32 ft, thence n 50 ft to beginning.  Hollister and Boyd's Addition.	lot 8 7 10 90 2 88 44 1 00 15 17	9, Long's Addition 12 9 77 2 55 39 1 00 13 71 lot 10, otherwise known as lot 3, blk 9, Long's Addition 12 9 77 2 55 39 1 00 13 71 lot 11, otherwise known as lot 4 blk known as lot 5 known		Rapids.  Town 7 North, of Range 11 West.  lot 10
10t 5	lots 1, 2, 3, 4 and 5 5 13 96 3 83 56 1 00 19 15 lots 7, 9 and 10 5 8 37 2 17 33 1 00 118 37 lots 15 and 18 5 58 1 45 22 1 00 8 25 lots 18, 20, 21, 22, 23 and 24 5 16 75 4 38 67 1 00 22 78	known as lot 5, blk   9, Long's Addition   12   5 58 1 46   22 1 00   8 26   lot 13, otherwise   known as lot 5, blk   9, Long's Addition   12   5 58 1 46   22 1 00   8 26   lot 14, otherwise	lots 3 and 4	lot 10
lot 119 17 73 4 61 71 1 00 24 05 lot 126 28 3 20 49 1 00 16 97 lot 131 27 28 7 09 1 09 1 00 36 46 Hoyt's Addition.  lot 11 40 91 10 63 1 64 1 00 54 18 Innis & McReynold's Addition.	lot 5	Nown as lot 8, blk   9, Long's Addition   12   9, 77   2, 55   39   1, 00   13, 71	Chapin & Booth's Addition.  lot 2 and w % of lot 9	Town 7 North, of Range 11 West.  lots 12 and 1323 1 50 39 06 1 00 2 95  Dolbee's Addition to City of Grand Rapids.  Town 7 North, of Range 11 West.  lot 10
Land 50 ft e and w by 120 ft n and s in n e cor lot 16, 4 11, 108 16 1 00 6 55 The e 24 ft lot 16 and w 28 ft of lot 17, extending s from Crosby st 150 ft, 3 83 1 00 15 1 00 5 96  C. Jones' Addition. lot 25	Powers Second Addition.  lots 1, 2 and 6	lot 23	lots 3 and 4	lots 3, 15, 16, 17, 22 and 23
Kellogg's Addition.  100 ft e and w by 190 ft n and s, com 150 ft w of n w cor blk 2, Holbrook's Add., 27 28 7 09 1 09 1 00 38 46  Kendall's Second Addition.  s 55 ft of lot 513 21 85 5 69 87 1 00 29 41	Remington Addition. und % of w % of lot 4	lot 6.	e ½ lot 4, less 20 ft off send. 1 6 00 1 56 24 1 00 8 80 lot 8 and w ½ lot 7. 2 20 00 5 20 80 1 00 27 00 lots 1 and 8 12 11 22 2 91 45 1 00 15 58 entire fi. 30 75 20 03 1 00 1 98 lot 5 37 75 20 03 1 00 1 98 lot 1 and 8 fl. 42 25 07 01 1 00 1 33	Fisher's Addition to City of Grand Rapids.  Town 7 North, of Range 11 West.  lots land 2
Kent Plat. e 20 ft of lot 21 2 :3 71 11 1 00 4 55	F 647 142 22 100 811	lot 18	Snell's Addition.  Com 32¼ ft zoutherly from n w cor blk 3, thence easterly 154 ft,thence southerly 82½ ft, thence westerly par with n line 154 ft, thence northerly 82½ ft to beginning, s of and adjoining land owned by J. O. Herron,  3 100 25 04 100 2 30  Land com at a point on the s w cor of blk 6, n 8 rods along Hudson st. 6 8 rods parallel with Grand st,	10
10 107 204 15 30 4 20 74 1 00 22 40 10 10 323 16 39 4 28 66 1 00 22 31 10 383 35 50 9 23 1 42 1 00 47 15 n ⅓ of lot 474 5 58 1 46 22 1 00 8 20 10 10 484 8 10 10 484 8 10 10 10 10 10 10 10 10 10 10 10 10 10	Roberts' Addition.   lot 1	P. Tregent's Subdivision.	s to Grand st, westerly along Grand st to beginning,	E. P. Fuller's Subdivision. Town 7 North, of Range 11 West. H. H. Dennis' Sub. lot 24
Kent Plat, Canal Basin.  und % of s 17 ft of mill lot D	e 32 ft of lot 1, w Broadway st 10 77 2 80 43 1 00 15 00 e 32 ft of lot 52 w Broadway st.	20	rods, w to beginning,  3 50 91 14 1 00 5 55  VILLAGE OF ROCKFORD.  Com 90 ft n of s e cor lot 1, thence w 82 ft, n 21 ft, e 82 ft, s to place of beginning, 92 75 12 100 4 79	Town 7 North, of Range 11 West.  lots 10 and 11
10t 332 8 85 13 1 00 5 25 10t 354 85 13 1 00 5 25 10t 354 85 13 1 00 5 25 10t 354 10t 373 1 64 42 07 1 00 3 18 10t 478 2 19 57 09 1 00 3 85 10t 478 2 19 57 09 1 00 3 85 10t 478 Long's Addition.	w 35 ft of lot 3 14   32 46 8 44 1 30 1 00 43 20     lots 18 and 14 21   94 67 24 62 3 79 1 00 124 08     Scribner and Turner's Second Addition.     lot 14 1   12 17 3 16 49 1 00 16 82     lot 15   1 4 05 1 05 16 1 00 6 29	n 30 ft of lots 9 and 10	A piece of land 10 rods n and s by 3 rods e and w off e side of lots 43 and 102,  Com 86 ft e of s w cor of lot 44, thence n 60 ft, e 22 ft, s 60 ft, thence w to place of beginning, 2 92 75 12 1 00 4 79	Jenks, Drew and Nichols' Addition to City of Grand Rapids.  Town 7 North, of Range 11 West, lot 29
lot 1	Shepard's Addition.  lot 12	Watson and Weston's Addition.  10 68	Com at s e cor of lot 7, thence w 100 ft, n 45 ft, e 100 ft, s to place of beginning, 1 95 50 08 1 00 3 53 lot 99	Allen McDowell's Addition.  Town 7 North, of Range 11 West.  1 71 44 07 1 00 3 22
w line of said ave to beginning, 4 5 58 1 46 22 1 00 8 26  L. G. Mason and Co.'s Subdivision.  lot 13 3 01 77 12 1 00 4 90 lot 15 3 3 01 77 12 1 00 4 90	Skinner and Provin's Subdivision.  lot 38	lot 6 and 8 1% ft of lot 7	lots 181 and 182 5 84 1 51 23 1 00 8 58 1 1 50 15 00 15 00 8 1 00 3 53 All of out lot 2, less 40 rods e and w by 12 rods n and s off n end, 18 acres. 9 73 2 53 39 1 00 13 65 out lot 232, 1 acres. 2 92 75 12 1 0 4 79 Town 9 North, of Range 11 West.	Town 7 North, of Range 11 West.  lot 31
n % of lot 12	lots 25, 27 and 28 1 47 70 12 40 1 91 1 00 63 01 lot 26	VILLAGE OF ALASKA.  lot 21	A lot bounded on the s by Spring st, on the w and n by land owned by Wm. J. Black, on the e by Allen & Rickert's mill yard, sec 36, 5 84 151 23 100 8 58 Com 33 rods s and 8 rods e of n w cor of se % of n w %, thence s 10 rods, e 4 rods, n 10 rods, thence w to place of beginning, sec 36, 49 13 02 100 164	lots 4, 5, 6, and 8 9 1 56 40 06 1 00 3 02
thence e 124 ft, n 234% ft, w to beginning, 20 81 5 42 83 1 00 28 06 Land beginning 104 rods n from n w cor of blk 9, run- ning thence n on e line of Muskegon st 8 rods and	s 80 ft of gore block 4 5 47 1 42 22 1 00 8 11 lot 7 5 30 1 87 21 1 00 7 88 1 s 13 2-12 ft of lot 8 .12 1 10 28 04 1 00 2 42 8 00 1 00 2 42	lot 5	Com 32 rods s and 12 rods e of the n w cor of se % of n w %, thence s 10 rods, e 10 rods, n 10 rods, thence w to place of beginning, sec 38, 49 13 02 100 164  VILLAGE OF SAND LAKE.  lots 4, 5, 6 and 13 3 8 85 2 30 35 100 12 50 lots 1, 2 and 3 and e	lot 3
extending e of uniform width 124 ft,  4 38 1 14 18 1 00 6 70  Land beginning 124 ft e of n w cor of blk 9, running thence e 20 ft and extending n of uniform width 112 rods, 3 83 1 00 15 1 00 5 98  E. L. McConnell's Addition.  lot 6 12 21 82 5 67 87 1 00 29 36  lot 7 12 16 37 4 25 65 1 00 22 27 lot 8 12 18 4 3 54 55 10 18 73	10t 6	VILLAGE OF CANNONSBURG. lot 43 and 8 % lot 44. 2 60 68 10 1 00 4 38 VILLAGE OF CEDAR SPRINGS.	5 of lot 4	Southwick & Wright's Addition.  Town 7 North, of Range 11 West.  lot 2
McElwee's Addition,  1ot 2	rods, thence e 3 rods to beginning, 15 6 98 1 81 28 1 00 10 07  Stewart and Ive's Addition.	lots 2 and 3	lot 21	lot 13 1 94 51 08 1 00 3 53
lot 10	Stewart and Ive's Addition, except 68 ft n and s by 28 71-100 ft e and w on the n side sold to Julia A. Campau, and except 50 ft e and w by 140 ft n and s in s w cor to Helmus,  1 9 77 2 55 39 1 00 13 71  Stewart and Ive's Addition.	e % of lots 5 and 6.18	10t 5	Van Leenwen's Addition to City of Grand Rapids.
Morrison's Addition.  n % of lots 46 and 47. 49 11 12 77 1 96 1 00 64 84 47 ft e and w by 50 ) ft n and s out of } se corlot 59 13 64 3 54 55 1 00 18 73 Northrop's 2d Addition. lot 5 12 28 3 20 49 1 00 16 97	Stocking and Allen's Addition.	29	lot 28	Town 7 North, of Range 11 West.  lot 34
lot 10. 21 83 5 67 87 1 00 29 36 lot 13. 12 28 3 2) 49 1 00 15 97 Northrop's 3d Addition.  lot 16. 1 1 64 42 07 1 00 3 18 and s 30 ft lot 15. 2 5 47 1 42 22 1 00 8 11	Lots 2 and 4, otherwise known as lots 7 and 8, blk 3, Long's addition, 1 89 73 10 34 1 59 1 00 52 66 Lot 8, otherwise known as then 3 of lots 14 and 15, Long's add, blk 3, 1 5 58 1 44, 22 1 00 8 26 Lot 9, otherwise known as lot 13, b k 3 Long's addition, 1 11 16 2 90 45 1 00 15 51 Lot 10, otherwise known as lot 15, blk 3, Long's Lot 10, otherwise known as lot 15, blk 3, Long's Lot 10, otherwise known as lot 15, blk 3, Long's	block 42 less w \( \frac{1}{2} \) of 1   06 1 00   3 06 \\   entire	Hinman's Addition.	n % of lot 18
Northrop's 2d Addition.    10t 5	addition, 1 13.96 3 63 55 1 00 19 15 lot 24	w % of lot 7	lot 14, less 12 ft off   4 75 1 25 19 1 00 7 19     Nash's Addition.   1 34 34 05 1 00 2 73	AUDITOR GENERAL'S OFFICE,  Lansing, Michigan, December 31, 1890.  Notice is hereby given that the State of Michigan has filed in the Circuit Court for the County of Kent
10ts 20 kind 24 2 10 00 19 00 0 00 1 00 100 00	tannery building produced and loo it if or it line of	**X, w to R. R., n 4 rds, e to a point due n of beginning, s to beginning, sec 38, 80 22 03 1 00 2 05  VILLAGE OF FISHER STATION.  lot 6	Atwater and Capen's Addition.  Town 7 North of Range 11 West.  lots 10 and 11	ing is a true copy; that it claims a decree against each parcel of land therein described for the amounts specified respectively, and in addition thereto of the amount of legal fees for personal service of subpena in each case where such service is actually made as provided in Section 53 of Act No. 195, Laws of 1889; that such petition will be brought on for a hearing
lot 12     3     10 90 2 83 44 1 00 15 17       lot 13     3 10 90 2 83 44 1 00 15 17       lot 14     3 10 90 2 83 44 1 00 15 17       lot 15     3 10 90 2 83 44 1 00 15 17       lot 16     3 10 90 2 83 44 1 00 15 17       lot 17     3 10 90 2 83 44 1 00 15 17       lot 17     3 10 90 2 83 44 1 00 15 17       lot 18     3 10 90 2 83 44 1 00 15 17       lot 19     3 10 90 2 83 44 1 00 15 17       lot 20     3 10 90 2 83 44 1 00 15 17	Coldbrook st, thence w 50 ft, thence s 100 ft to n line of Coldbrook st, thence e on said n line 50 ft, thence n 100 ft to place of beginning.  8 37 2 17 33 1 00 11 87  Lots 36 and 37, blk 4, otherwise known as lots 21, 22, blk 3, Long's Add, 4 22 33 5 50 89 1 00 30 02  Lots 39 and 40, blk 4, otherwise known as lots 2 and 3, blk 3, Long's Add, 4 19 54 5 08 78 1 00 28 40	12 29 04 1 00 2 45   VILLAGE OF GRANDVILLE.   Old Survey.   lot 7	Town 7 North, of Range 11 West.  lot 13	Notice is hereby given that the State of Michigan has filed in the Circuit Court for the County of Kent in Chancery, a petition of which the foregoing is a true copy; that it claims a decree against each parcel of land therein described for the amounts specified respectively, and in addition thereto of the amount of legal fees for personal service of subpoena in each case where such service is actually made as provided in Section 53 of Act No. 195, Laws of 1889; that such petition will be brought on for a hearing and decree at the next term of said Court, to be held on the first Monday of March, 1891, at Grand Rapids, in said County of Kent, that all persons interested in such lands and desiring to contest the lien claimed thereon for such taxes or any part thereof, shall appear in said Court and file with the Clerk thereof, their objection thereto, on or before said first Monday of March, 1891, and that in default thereof a decree will be taken as prayed for in said petition.  Notice is also hereby given that on the first Monday of May, 1891, the lands described in said petition, and for which an order of sale shall be made, will be sold for the taxes, interest, and charges thereon, as determined by said decree, at the County Treasurer's Office in the city of Grand Rapids, in said County of Kent.
lot 19     3     10 90 2 83 44 1 00 15 17       lot 20     3 10 90 2 83 44 1 00 15 17       lot 21     3 10 90 2 83 44 1 00 15 17       lot 22     3 10 90 2 83 44 1 00 15 17       lot 23     3 10 90 2 83 44 1 00 15 17       lot 24     3 10 90 2 83 44 1 00 15 17       lot 24     3 10 90 2 83 44 1 00 15 17       lot 13     4 10 90 2 83 44 1 00 15 17       lot 14     4 10 90 2 83 44 1 00 15 17       lot 15     4 10 90 2 83 44 1 00 15 17       lot 15     4 10 90 2 83 44 1 00 15 17	Lots 5 and 6, blk 7, otherwise known as lots 5 and 6, blk 5, Long's Add, 7 19 54 508 78 1 00 25 40 lot 3 8 5 58 1 46 22 1 00 8 26 lot 4 8 5 58 1 46 22 1 00 8 26 lot 5 8 5 53 1 46 22 1 00 8 26 lot 5 8 5 53 1 46 22 1 00 8 26	10t 8	W % of lot 7	that in default thereof a decree will be taken as prayed for in said petition.  Notice is also hereby given that on the first Monday of May, 1891, the lands described in said petition, and for which an order of sale shall be made, will be sold for the taxes, interest, and charges thereon, as determined by said decree, at the County Treasurer's Office in the city of Grand Bands.
lot 16	1 lot 2 9 11 16 2 90 45 1 00 15 51			

# TALE LOWETT TOTIONAL

THE		E/1/1/	JOUR	
SALE OF STATE TAX LANDS.	Town 10 North, of Range 9 West.	Town 7 North, of Range II West.	Town 6 North, of Range 12 West.	CITY OF GRAND RAPIDS. Town 7 North, of Range 12 West.
AUDITOR GENERAL'S OFFICE, Lansing, Mich., December 3i, 1890.	Section Acres. 100ths. Am't. Taxes. Interes. Collect Fee. Charg.	Section Acres. 100ths. 100ths. Intere Collect Fee. Charg	Section Acres. 100ths. 10three Taxes. Collect Fee. Charg	tion. tres. ths. xes. arges. al
Notice is hereby given that certain lands situated in the county of Kent bid off to the State for taxes of 1887 and previous years, and described in statements which will hereafter be forwarded to the	swxofnex28 40 \$3 92 \$1 01 \$0 16 \$1 00 \$5 00 8 xofne x of nex34 10 1 95 52 08 1 00 3 56	A piece of land on s w M, bounded n by Fuller's st, e by Carroll's st, s by Murphy's land, and w by an alley, 29 20 \$8 56 \$2 23 \$0 34 \$1 00 \$12 13	se 1 12 43 \$28 65 \$6 93 \$1 07 \$1 00 \$35 65	A parcel of land on sec 26 com at the n w cor of Indiana and Veto sts, running thence n 100 ft, w paralle
public auction, by said Treasurer at the county seat, on the first Monday of May next, at the time and	ex the s e 1 of same 34 30 3 21 83 13 1 00 5 17	A piece of land bounded e by Baker's land, n by Crosse's isnd, w by Stromsand's land, and s by Fulton st. 29 2 + 11 40 2 96 45 1 00 15 52 A piece of land bounded n by Phillipson's land, e by	made a made and a top of the for the for the first are the	with Veto at 893 ft to w line of blk 31, Shepard's ad dition, produced northerly, the ce s on said line 100 ft to p line of Veto at the real 893 ft to be line 100
place designated for the annual tax sales, if not pre- viously redeemed or canceled according to law. Said statements contain a full description of each parcel of said lands, and may be seen on application at the office of the County Treasurer after they are received by him.	M, being n 40 acres of lot 1, 135 40 4 43 1 14 18 1 00 6 77 ne M of sw M, 35 40 3 91 1 01 16 1 00 6 08	Fulton st. 29 2+ 11 40 2 96 46 1 00 15 82 A piece of land bounded n by Phillipson's land, e by an alley, w by DeYoung's land, s by Vandyne's, 29 14 7 42 1 83 30 1 00 10 65 A piece of land on w of s w w com 1t rods w of ne cor w % of s w %, thence s 6 chs 16 links, w 1 ch 53	thence w on said n line 4 4-100 chs, s 10 chs, s 181-100 chs, to the w line of said R. R. thence northeasterly along the w line of said R. R. to beginning, 12 28i 209 55 0s 100 3 72	the n w cor of sec 36, thence s 2% chs, w 5% chs, n con center line of Grandville ave. 2 chs 69 links e
The lands struck off to the State for Taxes of 1887, or other years at the tax sales in May last, will be	6 X	links, n 6 chs 16 links, e 1 ch 53 links, 29 2 17 11 4 45 68 1 00 23 24 A piece of land com 20 rods e of n w cor of se 16 of n w	Com at a point on the n line of sec 12, which is 2.70-100 c w of n e cor of w ½ of n w ½, running thence w on said n line 3 c, a 10 c, e 3 c, n 10 c to beginning.	used by R. R. co.  36 53 00 13 79 2 12 1 00 69 91  That part of n e K com 110 ft, wof n w cos bliveling.
offered subject to the right of redemption prescribed by law.  HENRY H. APLIN, Auditor General.	w % of w % of n w %	<ul> <li>4, thence e 20 rods, s 20 rods, w 20 rods, n 20 rods to place of beginning.</li> <li>2 50 5 83 1 51 23 1 00 8 57</li> <li>W 1 of w 1 of ne 1 of s w 1.</li> </ul>	of s % of se % .13 2 49 12 02 1 00 1 63	s 125 ft, e 123 ft to beginning. 36 39 75 10 33 1 59 1 00 52 6
ANNUAL TAX SALES.	s 90 acres of n w	A piece of land from n end of e % of n w % of 33 12 23 28 6 05 93 1 00 31 26	also 1-5 a at the junction of the C. and W. M. R. R.	Allyn's Addition.  18 93 4 93 76 1 00 25 6  G. M. Barker's Subdivision.
STATE OF MICHIGAN. To the Circuit Court for the County of Kent in Chan-	M of	N pt of n \( \) of s \( \) \( \) \( \) 34 \( \) 20  18 \( 62 \) 4 \( 44 \) 74  1 \( 00 \) 25 \( 20 \) A piece of land on s \( \) \( \) bounded s by Clinton road, w by Miller's land, n by Reed's Lake, e by Muir's land, \( 34 \) 6 \( 6 \) 98  1 \( 82 \) 28  1 \( 00 \) 10 \( 08 \)	Com.at the n e cor of vacant blk 4 w addition to the	Bissell and Harlan's Addition.
Cory:	yard in n e	Town 8 North, of Range 11 West. N pt of n e % of n w %,	U. S. military road to piace of beginning,  So 1 54 40 06 1 00 3 00  Com 116 ft w of the percorof vacant blk 4 waddition	lot 48
said State of Michigan, respectfully shows that the list of lands hereinatter set forth and marked "Schedule A," contains a description of all lands in said county of Kent upon which taxes were assessed for the years mentioned therein, and which	Town 6 North, of Range 10 West.	1 20 19 31 5 02 77 1 00 28 10 A piece of land com 38 rods e and 39 rods and 14 links s of n 1/2 post, sec 1, thence e 10 rods, s 16 rods, w 10 rods, n 16 rods to beginning,	to Grandville, running s 400 ft, w 16 ft to 1/2 line of sec 18, n on 1/4 line of said sec 440 ft, e 16 ft to beginning.  18 18 4 27 1 11 17 1 00 6 55 Com at a point on the s sec line of sec 21, which is 36 rods e of the w 1/2 line of said sec, running thence	lot 121
taxes, and which taxes have not been paid; together with the total amount of such taxes, with interest	pt of same e 2 70 6 09 1 58 24 1 00 8 91	1 1 3 21 84 13 1 00 5 18 A piece of land com at a point 20 rods e and 14½ rods s of n ½ post sec 1, thence s 4 rods, e 10 rods, n 4 rods, w 10 rods to beginning,	rods e of the w % line of said sec, running thence northeasterly to a point which is 53% rods e of said w % line of said sec, thence e on % sec line of sec 21 to the wline of L. S. and M. S. R. R., so called,	lot 14
Your petitioner further shows to the Court that said	island No. 3 9 1 47 13 02 1 00 1 63 e x of n e x 11 80 11 43 298 46 1 00 15 87 n e x of s e x 11 40 5 72 1 48 23 1 00 8 43 n w x 15 160 25 83 6 72 1 03 1 00 34 58  Town 7 North, of Range 10 West.	A piece of land com at a point 20% rods s of n % post sec 1, thence s 8 rods, e 10 rods, n 8 rods, w 10 rods to beginning, 1 50 1 61 41 06 1 00 3 08 s w 4 of n e fl % 6 44 8 02 2 08 32 1 00 11 42		
lands were returned to the Auditor General as delin- quent for non-payment of said taxes for said years respectively, and that said delinquent returns were made prior to the first day of July, 1889. Your petitioner further shows and avers that the	8 V of 8 W V 13 80 9 40 2 44 88 1 00 13 22	sek of swk 9 40 5 02 1 30 20 1 00 7 52	n w x of se x 22 40 10 39 2 70 42 100 14 51	lot 2 and n 1/4 of 3 3 \$313 66881 55812 55 \$1 (0 \$408 7)
Your petitioner further shows and avers that the taxes, interest, collection fee, costs of advertising and other expenses of sale, and the legal fees for personal	nw ¼ of ne ¼23 40 4 94 1 28 20 1 00 7 42 sw ¼ of ne ¼23 40 11 36 2 96 45 1 00 15 77 sw ¼ of ne ¼26 40 4 94 1 28 20 1 00 7 42	All of w % of n w % e of Rogue river, 11 20 8 90 2 32 36 1 00 12 58	w % of n e % 27 80 16 62 4 32 66 1 00 22 60 n w % of n w % .27 40 8 31 2 16 33 1 00 11 80 N % of n % of se %,	lot 8
respectively, and that said delinquent returns were made prior to the first day of July, 1889.  Your petitioner further shows and avers that the taxes, interest, collection fee, costs of advertising and other expenses of sale, and the legal fees for personal service of subpoons in each case where such personal service is actually made, are a valid lien on the several parcels of land described in said schedule.  Your petitioner further shows that the said taxes on said described lands have remained unpaid for more than one year from the first day of July next after their return to the Auditor General, and the said	Town 8 North, of Range 10 West. w % of n e %25 80 16 49 4 28 66 1 00 22 43	N % of n e % of n e %, 16 20 2 79 72 11 100 4 52	27 40 3 82 1 00 15 1 00 5 97 N 1/4 of n 1/4 of n 1/4 100 4 62 1 21 18 1 00 7 01	100 23
on said described lands have remained unplaid for more than one year from the first day of July next after their return to the Auditor General, and the said taxes not having been paid, and the same being now due and remaining unpaid as above set forth, your petitioner prays a decree in favor of the State of Michigan against each parcel of said lands, for the payment of the several amounts of taxes, interest, collection fee, cost of advertising, and other expenses of saic as computed and extended in said schedule.	Town 9 North, of Range 10 West.  se w of new 6 40 3 25 85 13 1 00 5 23 A piece of land com. at ne cor. n w fl w running s 40	N 10 acres of s w % of s e %.  17 10 1 23 32 05 1 00 2 60  10 acres in square form in the n w cor of 40 acres of s end of w % of s w %.	4 50 63 16 03 1 00 1 82	J. W. Brown's Subdivision. lot 1
due and remaining unpaid as above set forth, your petitioner prays a decree in favor of the State of Michigan against each parcel of said lands, for the payment of the several amounts of taxes, interest.	rods, w 20 rods, n 40 rods, e 20 rods to place of beginning, 5 5 2 45 64 10 1 00 4 19 A piece of land com. 46 1-100 rods e of n w cor of n w fl X, thence a 45 1-100 rods, s 121 45-100 rods, w 45 1-100	19 10 2 60 67 10 1 00 4 37 n ½ of n e ½ 20 80 9 67 2 51 39 1 00 13 57 A viece of land com. at the ½ post on p side see 39	Com 40 rods e of s w cor lot 2, thence n 20 rods, e to Alpine road, southeasterly on road to s line of lot 2, thence w to beginning, 13 2 9 23 2 40 37 1 00 18 00	Bryan and Ball's Subdivision.  A piece of land com at the s e cor lot 1; thence nor therly along the w line of Waterloo st 23 85-100 ft
collection fee, cost of advertising, and other expenses of sale, as computed and extended in said schedule, against the several parcels of land contained therein, and in addition thereto of the amount of legal fees for	N w fl 14, except 35 acres deeded to Vincent Goldsmith	ning, 22 10 75 5 71 1 49 23 1 00 8 48	Com at w line of lot 4 149 ft n of n line of Leonard st, thence n 50 ft, e 100 ft, s 50 ft, w 100 ft to beginning, 14 272 71 11 100 4 54 n w ¼ of s w ½.25 40 55 16 14 34 2 21 1 100 72 71	Waterloo sto the w line of said lot 1, thence e to place of beginning.  15 90 4 14 64 1 00 21 65
personal service of subpœna in each case where such service is actually made as provided in Sec. 53 of Act No. 185 of the session laws of Michigan for the year	deeded to J. M. Landers, 6 125 30 16 7 84 1 21 1 00 40 21 5 6 ½5 7 174 46 07 1 00 3 27	n % of n w % of n w %	Com at n w cor lot 7, blk 8, Stoner's add, thence w 74 ft, s 30 ft to n line of Bridge st, thence southeasterly to s w cor lot 7, thence n to beginning, 25 1 24 38 05 1 00 2 62	und 3-16 of lot 22 2 65 69 11 1 00 4 40 und 3-16 of lot 22 2 65 69 11 1 00 4 40
1889; and in default of payment of the said several sums computed and extended against said lands, that each of said parcels of land may be sold for the amounts due thereon as provided by law, to pay the	ne of Mnw M	w % of n e % of n w % of n w % . 1 5 68 18 03 100 189 n w % of n w % 1 10 137 35 05 100 277	Lot 2, except 3 acres, 19 perches described as follows: Com at n e cor of said lot 2, running thence south- erly along e line of said lot 2 11 chs 12 links, to a	und 3-16 of lot 24 2 65 39 11 1 00 4 44 und 3-16 of lot 25 2 65 69 11 1-00 4 44 und 3-16 of lot 26 2 65 69 11 1 00 4 44
lien as aforesaid.  And your petitioner will ever pray, etc.  HENRY H. APLIN,  Auditor General.	s w fi 1/4. 18 8: 12 66 8 30 51 1 00 17 47 A piece of land com. 55 rods a from n e cor of a e 1/4, thence s 15 rods, w 160 rods, n 15 rods, e 160 rods to place of beginning.	s % of n w % of n w %	post on the bank of Grand river, thence southwest- erly along the bank of Grand river 2 chs to a post, thence n 7°, w 6 chs 40 links, to a post at the root of a large linden tree, thence n 25°, w 6 chs 40 links, to a	und 3-16 of 10t 27 2 65 69 11 1 00 4 40 A. Campau's 2d Addition.  lot 18 and n 10 ft of lot 17 1 53 00 13 79 2 12 1 00 69 91
SCHEDULE A.	19 15 2 67 70 11 1 00 4 48 N pt of se % of se %. 19 25 5 73 1 48 23 1 00 8 44 E pt of n % of se % except % sore deeded to church,	All of n % of se % of s w % w of G. R. and I. R. R.,  1 15 137 35 05 100 277	post on n line of said lot 2, thence easterly along n line of lot 24 chs 46 links, to place of beginning, containing 3 a, 19 perches, more or less, 34 31 11 05 2 88 44 1 00 15 38	s 44 ft of lot 18 ex- cept w 22 ft
1887. Town 9 North, of Range 9 West.	21 49 8 61 2 23 34 1 00 12 18 Town 10 North, of Range 10 West.	w x of s w x 1 5 68 18 03 100 189 Com 15 chs 71 links s and 12 rods w of the center of sec 1, thence s 8 rods, w 4 rods, n 8 rods, e to place of beginning, 1 20 81 21 03 100 205	Town 9 North, of Range 12 West. ne 14 of ne 14 1 40 3 30 86 13 1 00 5 29	lot 19
Section Acres. 100ths. Am't o Taxes. Interes Collect Fee. Charge.	n w fl % of n e fl % 1 51 59 9 64 2 51 39 1 00 13 54 8 w % of s w % 1 4 01 14 01 3 65 56 1 00 19 22	Com 255% ft w of where the w margin of the G. R. and I. R. K. crosses the e and w % line, thence w 4 rods, s 15 rods, e 4 rods, n to place of beginning,	ne ¼ of n w ¼12 40 8 30 86 13 1 00 5 29 ne ¼ of se ¼14 40 4 06 1 06 16 10 0 6 28 s w ¼ of se ¼14 40 8 13 2 11 33 1 00 11 57 Town 10 North, of Range 12 West.	A. Campau's Piat, Gilbert's Subdivision. Lot 8.    10   32   17   17   17   17   17   17   17   1
n % of n w %11 80 \$13 64 \$5 18 \$0 55 \$1 00 \$20 37 Town 9 North, of Range 11 West. s % of n e % of n	se % of	w 14 of ne 14 6 80 5 92 1 54 24 1 00 8 70 se 14 of ne 14 6 40 2 74 70 11 1 00 4 55	e ½ of ne ½	A. Campau Piat, Morgan and Pierce Sub. of Lot 16.
	W % of n e % of n w % less 5 acres off e side, 9 15 1 18 31 05 1 00 2 54 8 8 4 0 1 n w 4 9 40 4 19 1 09 17 2 00 8 45	nw 14 of nw 14 6 40	se\frac{1}{2}	A. Campau Plat, Perkin's Sub. of Lot 1. lot 1 24 55 6 38 98 1 00 32 98
% of n w % 12 19 25 12 37 4 70 49 1 00 18 56 CITY OF GRAND RAPIDS. John Canfield Addition.	n % of ne % 12 80 28 03 7 28 1 12 1 00 37 42 se % of ne % 12 40 14 01 8 65 56 1 00 19 23 w % of se % 12 80 5 66 1 45 22 1 00 8 23 se % n w % 15 40 3 50 90 14 1 00 5 54	e % of s w % 6 90 5 58 1 44 22 1 00 8 19 8 6 % of n w % 10 40 6 04 1 58 24 1 00 8 86	n e %, except school house site on ne cor ) 9 159	Carpenter's Subdivision.  1 ot 12
lot 6     4 14 1 57     17 1 00     6 88       lot 7     4 14 1 57     17 1 00     6 88       lot 8     4 14 1 57     17 1 00     6 88	a w % of s w % .15 40 5 37 88 13 1 00 5 38 Com 10 rods n and 4 rods east of the center of sec 18 running n 8 rods, e 8 rods, s 8 rods, w 8 rods to begin-	n % of ne % of nw %	se % of ne %10 40 348 91 14 100 553 se % of ne %10 40 348 91 14 100 553 ne % of ne %10 40 633 165 25 100 923	lot 109
lot 11     4 14 1 57 17 100 6 88       lot 12     4 14 1 57 17 1 00 6 88       lot 12     4 14 1 57 17 1 00 6 88       lot 32     4 14 1 57 17 1 00 6 88       lot 87     2 75 1 05 11 1 00 4 91	Com 26 rods e and 10 rods n of the center of sec 18, thence n 8 rods, e 4 rods, a 8 rods, w 4 rods to begin- ning. 18 92 23 04 100 2 19	w k	sw x of se x 10 40 3 48 91 14 1 00 5 53 s x of ne x 11 80 6 91 1 80 28 1 00 9 99 n w x of 11 160 11 51 2 99 46 1 00 15 36	Colt and Co.'s Addition. w 25 ft of lot 20 3 27 31 7 10 1 09 1 00 36 50 Colt and Curtis' Partition Plat.
1888. Town 5 North, of Range 9 West.	Com 8 rods w of the R. R. line on e and w & line of sec 18 of the s w & of n e & thence w & rods, n 10 rods, e 4 rods, s 10 rods to beginning. 18 91 23 04 1 00 2 18	Com 10 rods s of n e cor of s e &, thence w 10 rods, s 40 rods, e 10 rods, thence n to place of beginning, 28 2 50 1 09 28 04 1 00 2 41	sw % of ne %12 40 287 74 11 100 4 72 se % of sw %12 40 287 74 11 100 4 72	Part of lot 97, beginning at a point where n line of Leonard st intersects e line of D., G. H. and M. R. R. grounds, thence a along leonard of 198 ft.
grist mill lot29 5 98 26 04 1 00 2 28 Town 6 North, of Range 9 West.	Com 13 rods w of R. R. line on e and wline sec 18, thence running in a southerly direction 113 ft, w 40 ft, n 113 ft, e 40 ft to beginning, 18 79 20 03 100 2 02	Ne % of s w % less 13 rods n and s by 16 rods e and w off n e cor, 29 38 71 2 30 59 69 1 60 2 98	se % of12 160     11 51 2 99     46 1 00 15 96       ne % of ne %3 40     2 30 59     05 1 00 3 98       ne % of ne %3 40     2 30 59     09 1 00 3 98       se % of ne %3 40     1 90 49 08 1 00 3 47	lib ft, thence w 60 ft, thence s 31 ft, thence w 40 ft to Plainfield ave, thence s w along said ave 45 ft thence s to place of beginning,  89 78 18 15 2 79 1 00 91 73
Se M less 50 acres, being 67 rods e and w, and 119 rds n and souts w cor, and less 32 acres out s e cor, com at se cor of sec, n 133 rds, w 16 rods, a 19 rds, w 28 rds, s to sec line, e to beginning, less R R, less 34	A piece of land com 9 rods e of a point opposite e 1/2 line of sec 18, where R. R. crosses said line, running n on R. R. line 35 rods, w 149 ft, s 35 rods, e 149 ft to R. R. line 35 rods, e	8 W M of n e M 33 40 6 01 1 57 24 1 00 8 82 W M of n e M 33 80 7 25 1 89 29 1 00 10 44 Town 10 North, of Range 11 West	ne klofs w kl. 13 40 2 30 59 09 1 00 3 98 n w kl of s w kl. 13 40 1 90 49 08 1 00 3 47 s w kl of s w kl. 13 40 1 90 49 08 1 00 3 47 s e kl of 13 160 11 51 2 99 46 1 00 15 96	Converse's Replatted Addition. n 35 ft lot 10
acres off saide lying between Rolf's and Husteel's land.  8 88 10 10 2 64 40 1 00 14 14	Com at a point where R R line crosses & line e and w of sec 15, on w side of said R R, running w 125 ft, s 16 rods, e 10 rods to R R line, n to beginning,	w % of s w % 2 80 11 51 2 99 46 1 00 15 96 s e % of s w ft %. 2 82 11 72 3 05 47 1 00 16 24 e % of s w %16 80 10 86 2 83 43 1 00 15 12	n.w ½ of	lot 6. 9 16 18 4 20 65 1 00 21 96 lot 8. 14 14 80 8 85 59 1 00 20 24 Corbitt's Subdivision.
Town 7 North, Range 9 West. Laud bounded n by highway,e by Frank Sayle's land, a by Mrs. Fallas' land, w by Mrs. Fallas' land and Fred Hooper's land	18 321 84 13 1 00 5 18 Com 10 rods w of the R R Line on e and w line of sec 18, s side of s w ¼ of n w ¼, running w 5 rods, n 10 rods, e 5 rods, s 10 rods to beginning,	e X of n w X 20 80 13 52 3 52 54 1 00 18 58 n e X of n e X )	ne k of ne k 15 40 474 124 19 100 7 17 ne k of ne k 18 40 2 45 63 10 1 00 4 18 n k of ne k of se k 18 80 7 13 1 84 29 1 00 10 26	n % of lot 18 4 10 1 07 16 1 00 6 33 Cumming and Ferry's Addition.
8 W M of 8 W M	n % of ne %	less 7½ acres by J. Dines 28 82 50 2 23 59 09 1 00 3 91 8 w ¼ of n w fl. ¼30 52 10 67 2 77 43 1 00 14 87 n e ¼ of s w ¼ 30 40 6 44 1 68 26 1 00 9 38	nw % of nw %.22 40 3 20 84 13 1 00 5 17 ne % of sw %22 40 2 46 64 10 1 00 4 20 ne % of23 160 9 34 2 43 87 1 00 18 14 ne % of nw %23 40 1 96 51 08 1 00 3 55	n 115 ft of lot 18 12 1. 8 18 49 1 00 16 82 n 110 ft. of lot 44 13 52 3 51 54 1 00 18 57  Dexter Fraction.
lot 8 of	W M of s W M of n W M	w % of s w fi % 30 92 18 83 4 90 75 100 25 48 s w % of n w fi % 31 50 11 65 3 03 47 100 16 15 s e % of n w % 31 40 7 92 2 07 82 100 11 31 n e % of s w % 31 40 7 92 2 07 32 1 00 11 31	n % of se % 23 80 4 18 1 09 17 1 00 6 44 se % of se % 23 40 1 96 51 08 1 00 3 55 ne % of 24 160 8 55 2 22 34 1 00 12 11 n w % of 24 180 8 55 2 22 34 1 00 12 11	e % of lot 2 2 6 98 1 81 28 1 00 10 07 e % of lot 3 2 6 98 1 81 28 1 00 10 07 e % of lot 6 2 6 98 1 81 28 1 00 10 07 lot 5 6 8 3 5 50 9 23 1 42 1 00 47 18
# of se k of n w k	w M of ne M 30 20 190 50 08 100 3 48 e M of n w M of ne M 35 20 94 25 04 100 2 23 e M of n w M 36 80 4 78 123 19 100 7 14	nw % of sw % 81 50 11 65 3 03 47 1 00 16 15 se % of sw % 81 40 7 92 2 07 82 1 00 11 81	sw 14 of	w 8 ft of n 74 ft of lot 5 11 2 78 71 11 100 4 55
nwk	** ** ** ** ** ** ** ** ** ** ** ** **	ne % of s w ½34 40 5 42 1 40 22 1 00 8 04 nw ¼ of s w ½   less land by T.   S. & M. R. R.   34 40 6 01 1 57 24 1 00 8 82 s e % of s w ½34 40 7 21 1 88 29 1 00 10 38	nw 1 of nw 1 25 40 1 84 48 07 1 00 3 39 ne 1 of ne 1 28 40 1 39 37 06 1 00 2 82 A piece of land com at the sw cor of e 1 of se 1.	lot 15.
beginning to rous n of a post on a side sec is, run-	a mr l/ of a mr fl l/ in a same and an area	se % of sw % 34 40 7 21 1 88 29 1 00 10 38 Town 5 North, of Range 12 West. s % of n w % 12 80 12 98 3 37 52 1 00 17 87	ne & ofn w M. 25 40 1 84 48 07 1 00 3 39 nw ¼ ofn w M. 25 40 1 84 48 07 1 00 3 39 nw ¼ ofn w M. 25 40 1 39 37 08 100 2 82 A piece of land com at the sw cor of e ¾ of se ¾. running n 160 rods, e to high banks of the river, thence in a southeasterly course along said high banks to the Muskegon and Cedar Springs state road, thence w along said state road to beginning, 26 79 17 84 464 71 1 00 24 19 A piece of land com 2 rods w and 8 rods no face cor of	fi lot 7
57% rods long n and soft s w cor 15 154 19 04 4 95 75 1 00 25 75 1 w % of s w % 22 40 1 18 29 05 1 00 2 47 % of n % of	e % of swfi % 4 72 14 03 8 64 56 1 00 19 23 se % of 4 160 47 93 12 45 1 92 1 00 63 30 Und % of a piece of lance 50 ft wide off ne'ly side of	8 N W M of R W M . 27 40 861 223 34 1 00 12 18 1 N W M of R W M . 27 40 4 58 1 20 18 1 00 6 96 N W M of R 6 M . 27 40 38 12 991 1 52 1 00 50 55 5 8 6 M of S 6 M	26 79 17 84 4 64 71 1 00 24 19 A piece of land com 2 rods w and 8 rods n of s e cor of n e ¼ of s e ¼, and running n 8 rods, w 10 rods, s 8 rods, e 10 rods to beginning,	w % of lot 8 1 8 87 2 17 33 1 00 11 87
ne 4	intersection of Plainfield road with s boundary line of n ¼ of sec 18; thence n 20° 30' e along center of said road 12 88-100 chs; thence s 60° 30' e 18 55-100 chs;	Town 6 North, of Range 12 West.  E 1 acre of n 6 acres of n % of n w fl %, e of Grandville plank road.	29 50 62 17 02 100 181 8 e ½ of n w ½35 40 2 68 69 11 100 448 e ½ of n w ½36 80 411 108 16 100 6 35 n e ½ of s e ½36 40 2 55 67 10 100 4 32	W M of lot 8
w % of s w % of s e %	thence n 39° 80′ walong said lith 21 87-100 chs to beg, 18 6 25 1\62 25 1 00 9 12 6 % of ne %	Town 5 North, of Range 12 West.  8 % of n w %12 80 12 98 3 37 52 1 00 17 87  8 % of n w %27 80 861 2 23 34 1 00 12 18  n w % of s w %27 40 4 58 1 20 18 1 00 6 96  n w % of n e %27 40 3 68 95 15 1 00 5 78  s e % of s e %27 40 38 12 991 152 1 00 50 55  Town 6 North, of Range 12 West.  E 1 acre of n 6 acres of n % of n w fl %, e of Grandville plank road,  1 1 4 19 1 09 11 1 00 6 45  E % of s % of w 2.5 of n % of s % of n e % of s e %,  1 25 98 25 04 1 00 2 27  Com at a point 42 roads and 892 ft w of % sec post on e	CITY OF GRAND RAPIDS. Town 7 North, of Range 12 West.	cept parts sold to Hage, Ryder and Lindhout
1 W K of s e K . 4 40 8 92 2 32 86 1 00 12 80 1 N of s w K . 6 75 83 10 32 2 69 41 1 00 14 42 1 W K of s w K . 6 85 80 5 16 1 33 21 1 00 7 70 1 W K of s w K . 6 40 5 16 1 33 21 1 00 7 70 1 W K of s w K . 7 86 75 5 48 1 43 22 1 00 8 13 1 W K of s w K . 7 38 45 5 48 1 43 22 1 00 8 13 1 8 K of s w K . 7 38 45 5 48 1 43 22 1 00 8 13 1 8 K of s w K . 7 9 40 7 02 1 83 28 1 00 10 18 18 18 18 18 18 18 18 18 18 18 18 18	rods wide on e side reserved for : 20 5 178 46 07 100 3 29  A piece of land on n w x, fronting on Fulton st and lying eof Gafaey's land, being 4 rods a god a rod w to 40	Com at a point 42 rods s and 892 ft w of 4 sec post on e side sec 1, running thence w 50 ft, s 132 ft, e 50 ft, n 132 ft to beginning,  1 20 2 25 59 09 1 00 3 93  Com at a point 40 rods s of 4 post on e side of sec 1 and w 80 rods, a 100 ft to place of beginning.	Land beginning 16 rods e from s w cor of e 36 of s w 34, running thence n 40 rods, thence w to R. R., thence southerly along R. R. to n line of Leonard st, thence	Ellsworth's Addition.  lot 14
				deep off e side   21 15 90 4 14 64 1 00 21 68
		e side of sec 1, running thence w 50 ft, s 132 ft, e 50 ft.	M. R. R., extending from lot 424, Leonard & Co.'s Add., to the n limits of the city of Grand Rapids, excepting therefrom all public sts and alleys, 13 8 21 2 14 33 100 11 68	Englishin 1 dd islan
n n 1/ 94 90 1 51 90 00 1 00 0 mg	and s by Larges' land, and w by city line, 29 279 78 11 1 to 463  A piece of land on n w K, bounded n by Vander- brook's land, e by highway, s by Datimas' land, and w by Bockstal's land,	Com at a point 40 rods s and 80 rods w of e % sec post on e side sec 1, running thence s 165 ft, e 100 ft, n 165 ft, w 100 ft to beginning, 1 37 2 11 54 08 1 00 3 78	Land on a w V of a w V hadinaing & rade w from a c	lot 13 2 10 90 2 85 44 1 00 15 17 Grand Addition.
10 % 018 6 % 24 40 7 28 1 90 20 1 00 10 47		n 15 acres of n fl 1/2 of n e 1/2 8 15 3 13 82 18 1 00 5 08 N w fl 1/2 n of Grandville road and s of Grand	hand com at intersection of wilne of Fremont st with the n line of Springfield st, thence w to the w line	e 44 ft of w 88 feet of lots 9 and 10
W N of 8e M	A piece of land on n w 1, bounded n by Boshareta's land, e by Holland st, s by Koernoljes' land and w by Defriend's land.	A piece of land bounded on s by Grandville road, e by	a 86 9-12 ft to place of beginning,  23 21 64 562 87 100 29 13  Land com at a line of sec 24, 24 rods e of s w cor of said sec, thence w 50 ft, n 100 ft, e 50 ft, s 100 ft to place of beginning.  24 2 7 2 8 38 100 13 31	

CITY OF GRAND RAPIDS. CITY OF GRAND RAPIDS. VILLAGE OF GRANDVILLE. Boynton and Judd's Lake Addition. Town 7 North, of Range 11 West. Grove and Brewer's North St. Addition. Tanner Taylor's Addition. Judd's Sub. of lots 1, 13, 14, 15, 22 and 23. Interest. Collect'n Fee. Am't of Taxes. Interest. Collect'n Fee. Charges. Am't of Taxes. Interest. Collect'n Fee. Charges. \$0 35 \$0 00 \$0 01 \$1 00 \$1 45 35 00 01 1 00 1 45 35 09 01 1 00 1 45 35 09 01 1 00 1 45 35 09 01 1 00 1 45 35 09 01 1 00 1 45 35 09 01 1 00 1 45 35 09 01 1 00 1 45 lots 1 and 7...... 1 9 77 2 55 39 1 00 13 71 | S. Holcomb and J. Burton's Subdivision. | S. Holcomb and J. Burton's Subdivision. | 105 | 16 | 100 | 6 25 | | Holbrook's Addition. VILLAGE OF KENT CITY. Ed. L. Briggs' Addition to City of Grand Rapids. Town 7 North, of Range 11 West. 3 75 98 15 1 00 5 88 VILLAGE OF LOWELL. S. A. Brown's Subdivision. lot 7 except n 42 ft and s % of lot 8.... 1 17 99 4 68 72 1 00 24 39 66 ft n and s by i32 ft e and w front on w line Charles Land com 4 rods e of n end of Horatic st on e line, n 10 rods, e 16% ft, s 10 rods, w to beginning.
21 06 01 1 00 1 28 and s % of lot 8... 1 17 99 4 68 72 1 00 24 39 10t 5...

66 ft n and s by i32 ft e and w front on w line Charles st com at s e cor blk 2, Southwick's addition, vacated, 9 17 73 4 61 71 100 24 05 55 ft n and s by 182 ft e and w, com s w cor blk 1

Southwick's add 10 13 64 3 54 55 1 00 18 73 10t 14 10 24 05 10t 18 73 10t 14 10 18 75 10t Town 6 North, of Range 9 West. Town 6 North, of Range 9 West.

Land 60 rods n of the % stake on w line sec 1, e 12 rods n 4 rods, e 4 rods, n 6 rods, w 16 rods, s to beginning, sec 1, n 10 rods, e 16% ft, s 16 rods, w to beginning, sec 1, n 10 rods, e 16% ft, s 16 rods, w to beginning, sec 1, n 10 rods, e 16% ft, s 16 rods, w to beginning, sec 1, n 10 rods, e 16% ft, s 16 rods, w to beginning, sec 1, n 10 rods, e 16% ft, s 16 rods, w to beginning, sec 1, n 10 rods, e 16% ft, s 16 rods, w to beginning, sec 1, n 10 rods, e 16% ft, s 16 rods, w to beginning, sec 1, n 10 rods, e 16% ft, s 16 rods, w to beginning and 4... 6 1 00 25 04 1 00 2 30 e % of 10 t9... 8 9 13 1 59 25 1 00 8 97

Land com 22 ft e of n w cor lot 1, s 116 ft, e 19 ft, n 116 ft, w to beginning and 16 ft off s end lot 1, 11 5 00 1 30 20 1 00 7 50

Lot 4 and 4 rods e and w by 3 rods n and s out of s e cor lot 3, 35 8 16 2 13 33 1 00 11 62

Chapin & Booth's Addition.

lot 2 and w % of lot Porter's Addition. ...... 5 25 91 6 74 1 04 1 00 34 69 lots 12 and 13......23 1 50 39 04 1 00 2 95 Dolbee's Addition to City of Grand Rapids. Town 7 North, of Range 11 West. lot 10...... 5 72 1 49 23 1 00 8 44 Land 50 ft eand w by 120 ft n and s in n e cor lot 18,
4 11 1 08 16 1 00 6 35

The e 24 ft lot 16 and w 28 ft of lot 17, extending s from
Crosby st 150 ft, 3 83 1 00 15 1 00 5 98

C. Jones' Addition. Everett's Addition. Powers' Second Addition. Town 7 North, of Range 12 West. lot 1. 2 41 10 lot 4. Richards & Wickham's Plat. Fisher's Addition to City of Grand Rapids. Town 7 North, of Range 11 West, P. Tregent's Subdivision. Land beginning at the n e cor lot 20, thence w 32 ft and extending s, of uniform width 90 ft.

5 47 1 42 22 1 00 8 11 8 49% ft of lot 20.... 2 74 71 17 1 00 4 55 n 49% ft s 148 ft lot 2 74 71 17 1 00 4 55 n 49% ft s 148 ft lot 2 74 1 00 8 83 Town 7 North, of Range 11 West. lots 10 and 11...... 7 29 1 90 29 1 00 10 48 VILLAGE OF ROCKFORD. J. Aldrich Smith Sub. of Lots 7, 8, 9, 10, 11 and 12. Martin Hockstra's Subdivision. Van Buren and Tuther Sales 1 1 32 1 00 11 55 101 ... 5 8 12 2 11 32 1 00 11 55 101 1... 8 8 12 2 11 32 1 00 11 55 101 2... 8 8 12 2 11 32 1 00 11 55 101 3... 6 8 12 2 11 32 1 00 11 55 101 7... 8 8 12 2 11 32 1 00 11 55 101 7... 8 8 12 2 11 32 1 00 11 55 Scribner and Turner's Second Addition. Long's Addition. long's Addition.

lot 1 33 50 8 71 1 34 1 00 44 55 n ½ of lot 8 4 5 58 1 46 22 1 00 8 28 lot 10 and s ½ of lot 9 4 15 36 4 00 61 1 00 20 97 lot 11 4 16 75 4 36 67 1 00 22 78 A triangular piece of land com at the intersection of Plainfield ave and Taylor st, thence northerly on the e side of Taylor st 55 ft, thence easterly on the s line of lot 11 to said ave, thence southwesterly along w line of said ave to beginning,

4 5 58 1 46 22 1 00 8 26 Town 6 North, of Range 12 West. Watson and Weston's Addition. A. L. Skinner's Addition. Town 7 North, of Range 11 West. Skinner and Provin's Subdivision. Town 9 North, of Range 11 West. Town 9 North, of Range 11 West.

A lot bounded on the s by Spring st, on the w and fi by land owned by Wm. J. Black, on the e by Allen & Rickert's mill yard, sec 36, 5 34 151 23 100 8 58.

Com 32 rods s and 8 rods e of n w cor of se ½ of n w ½, thence s 10 rods, e 4 rods, n 10 rods, thence w to place of beginning, sec 36, 49 13 02 100 164.

Com 32 rods s and 12 rods e of the n w cor of se ½ of n w ½, thence s 10 rods, e 10 rods, n 10 rods, thence w to place of beginning, sec 36, 49 13 02 100 164. Canton Smith's Addition.

lots 25, 27 and 28,.... 1 47 70 12 40 1 91 1 00 63 01 lot 28,..... 3 7 95 2 07 32 1 00 11 34 Power's Paris Addition. Town 6 North, of Range 11 West. VILLAGE OF ALASKA. VILLAGE OF SAND LAKE. Robinson's Fair Ground Addition. Town 6 North, of Range 11 West. w 50 ft lot 33 ...... 1 56 41 06 1 00 3 03 A piece of land com at n e cor of n w % blk 15, running thence s 7 rods, thence w 3 rods, thence n 7 rods, thence e 3 rods to beginning, 13 64 3 54 McElwee's Addition. 24 55 6 38 98 15 6 98 1 81 28 1 00 10 07 McLaren's Addition. Stewart and Ive's Addition. ...... 2 5 46 1 42 22 1 00 2 65 69 11 1 00 Page's Sub. Town 7 North, of Range 11 West Mills' Addition. Ware's Addition. One acre of land in square form in secor of blk 16, Stewart and Ive's Addition, except 65 ft n and s by 205 71-100 ft e and w on the n side sold to Julia A. Campau, and except 50 ft e and w by 140 ft n and s in s w cor to Helmus, 1 9 77 2 55 39 1 00 13 71 w % of .......34 2 31 60 09 1 00 4 00 10 90 2 83 44 1 00 15 17 10 90 2 83 44 1 00 15 17 10 90 2 83 44 1 00 15 17 8 18 2 13 23 1 00 11 64 88 22 04 88 22 04 2 65 69 11 88 22 04 88 22 04 8 55 93 14 Van Leenwen's Addition to City of Grand Rapids. Town 7 North, of Range 11 West. Mohrhard's 2d Subdivision. Stewart and Ive's Addition. 4 18 1 09 17 1 00 6 44 White's Second Addition. VILLAGE OF SEGWUN. Skinner and Provin's Sub. Morrison's Addition. Town 7 North, of Range 12 West Town 6 North, of Range 9 West. entire 41 loss w 1/2 of lots 2 and 3 42 entire 46 lots 1, 4, 5 and 8 48 n % of lots 46 and 47.
47 ft e and w by 50 }
ft n and s out of }
s e cor lot 59..... 49 11 12 77 1 96 1 00 64 84 w % of blk 1, except lots 13 and 14 for st 1 &3 50 8 71 1 34 1 00 44 55 1 59 41 06 1 00 1 59 41 06 1 00 9 50 2 47 38 1 00 8 54 2 23 34 1 00 8 54 2 23 34 1 00 8 54 2 23 34 1 00 2 28 62 10 1 00 4 77 1 05 16 1 00 4 77 1 25 19 1 00 3 18 84 13 1 00 3 18 84 13 1 00 1 59 41 06 1 00 1 59 41 06 1 00 Land com 500 ft w of Mich avenue on front st, w 40 ft, north to R. R. land, e 40 ft. s to beginning, sec 11, 1 20 31 05 1 00 2 55 Stocking and Allen's Addition.
n % of lot 1.......11 4 38 1 14 18 1 00 6 70 5 93 1 55 24 1 00 8 72 n ½ and s ½ of s ½ of lot 15, 9 02 2 35 36 1 00 12 73 8 12 2 11 32 1 00 11 55 6 77 1 77 27 1 00 9 81 4 74 1 23 19 1 00 7 16 7 22 1 87 29 1 00 10 38 Northrop's 2d Addition. Tanner Taylor's Addition.

Lots 2 and 4, otherwise known as lots 7 and 8, blk 3, Long's addition, 1 29 73 10 34 1 59 1 00 52 66 Lot 8, otherwise known as then n's of lots 14 and 15, Long's add, blk 3, 1 5 58 1 46 22 1 00 8 26 Lot 9, otherwise known as lot 13, b k 3 Long's addition, 1 11 6 2 90 45 1 00 15 51 Lot 10, otherwise known as lot 13, b k 3 Long's addition, 1 12 65 3 63 56 1 00 19 15 lot 24 2 22 23 5 80 89 1 00 30 02 Lots 30, 31 and 32, otherwise known as lot 1, blk 2, Long's addition, 2 22 23 5 80 89 1 00 30 02 Lots 30, 31 and 32, otherwise known as lot 1, blk 2, Long's addition, 3 54 84 42 52 19 1 00 72 28 Part of blk 3, not subdivided into lots, described as follows: Com at a point on e line of Canal st 230 ft so of Legrand st, thence so Canal st 104% ft, thence e to w line of Ionia st 250 ft, thence n on w line of Ionia st about 234 ft to land owned by O'Keefe, thence wat right angles with Ionia st 100 ft, thence s 20 ft, thence southwesterly about 115 ft, thence w to e line of Canal st to beginning.

Part of blk 3, beginning at a point on e line of stone tannery building produced and 100 ft n of n line of Coldbrook st, thence e on said n line 50 ft, thence n 100 ft to place of beginning.

Lots 36 and 37, blk 4, otherwise known as lots 21, 22, blk 3, Long's Add, 4 23 3 5 80 89 1 00 30 02 Lots 39 and 40, blk 4, otherwise known as lots 2 and 3, blk 3, Long's Add, 4 19 54 5 08 78 1 00 25 40 Lots 5 and 6, blk 7, otherwise known as lots 5 and 6, blk 5, Long's Add, 4 19 54 5 08 78 1 00 28 40 Lots 5 and 6, blk 7, otherwise known as lots 5 and 6, blk 5, Long's Add, 4 19 54 5 08 78 1 00 28 40 Lots 5 and 6, blk 7, otherwise known as lots 5 and 6, blk 5, Long's Add, 4 19 54 5 08 78 1 00 28 40 Lots 5 and 6, blk 7, otherwise known as lots 5 and 6, blk 5, Long's Add, 4 19 54 5 08 78 1 00 28 40 Lots 5 and 6, blk 7, otherwise known as lots 5 and 6, blk 5, Long's Add, 4 19 54 5 08 78 1 00 28 6 Lot 5 8 36 58 1 46 22 1 00 8 25 lot 6 8 5 58 1 46 22 1 00 8 25 lot 6 8 5 58 1 46 22 1 00 8 25 lot 6 8 5 58 1 46 22 1 00 8 25 Tanner Taylor's Addition. 12 28 3 20 49 -1 00 21 82 5 67 87 1 00 12 28 3 20 49 1 00 Town 9 North, of Range Jil West. Northrop's 3d Addition. 4 778 1 25 19 1 00 7 19 Hinman's Addition. Page's Subdivision. lot 14, less 12 ft off | e side..... .... 1 5 58 1 46 22 1 00 4 75 1 25 19 1 00 7 19 Town 10 North, of Range 11 West, AUDITOR GENERAL'S OFFICE, Lansing, Michigan, December 31, 1890. ph Penny's Addition.

1 16 37 4 25 65 1 00 22 27
1 16 37 4 25 65 1 00 22 27
1 8 18 2 13 33 1 00 11 64
1 16 37 4 25 65 1 00 22 27
1 8 18 2 13 33 1 00 11 64
1 16 37 4 25 65 1 00 22 27
1 16 37 4 25 65 1 00 22 27
1 16 37 4 25 65 1 00 22 27
1 16 37 4 25 65 1 00 22 27
2 16 37 4 25 65 1 00 22 27
2 8 18 22 28 3 27 1 00 107 37
2 16 37 4 25 65 1 00 22 27
2 8 18 22 28 3 27 1 00 107 37
2 16 37 4 25 65 1 00 22 27
2 76 38 19 36 3 06 1 00 100 30
3 10 90 2 83 44 1 00 15 17
3 10 90 2 83 44 1 00 15 17
3 10 90 2 83 44 1 00 15 17
3 10 90 2 83 44 1 00 15 17
3 10 90 2 83 44 1 00 15 17
3 10 90 2 83 44 1 00 15 17
3 10 90 2 83 44 1 00 15 17
3 10 90 2 83 44 1 00 15 17
3 10 90 2 83 44 1 00 15 17
3 10 90 2 83 44 1 00 15 17
3 10 90 2 83 44 1 00 15 17
3 10 90 2 83 44 1 00 15 17
4 10 90 2 83 44 1 00 15 17
4 10 90 2 83 44 1 00 15 17
4 10 90 2 83 44 1 00 15 17
4 10 90 2 83 44 1 00 15 17
4 10 90 2 83 44 1 00 15 17
4 10 90 2 83 44 1 00 15 17
4 10 90 2 83 44 1 00 15 17
4 10 90 2 83 44 1 00 15 17
4 10 90 2 83 44 1 00 15 17
4 10 90 2 83 44 1 00 15 17
4 10 90 2 83 44 1 00 15 17 Nash's Addition. Joseph Penny's Addition. Com n wown to Norta, of Range 11 west.

Com n w cor of se ½, s 20 rods, e 20 rods, n 20 rods, w 20 rods, sec 25, 2 50-100 acres.

3 97 1 03 16 1 00 6 16

Com 18 rods e and 30 rods n of sw cor of n e ¼ of n e ¼, w to R. R., n 4 rds, e to a point due n of beginning, s to beginning, sec 26, 80 22 03 1 00 2 05 lot 4.

s ¼ of lot 8.

lot 9.

lot 10.

lot 13.

lot 14.

lot 10.

lot 15.

lot 15.

lot 16.

lot 23 and 24.

lot 10 lot 15. VILLAGE OF FISHER STATION. VILLAGE OF SOUTH GRAND RAPIDS. lot 18...... 1 12 29 04 1 00 2 45 VILLAGE OF GRANDVILLE. Old Survey. lot 7.
lot 8.
lot 9.
lot 10.
lot 11.
lot 37.
lot 44.
lots 72, 73, 88 and 89.
lot 190. 35 09 35 09 35 09 35 09 35 09 44 11 31 08 3 99 1 03 2 17 56 

35 09 35 09 35 09 35 09

lots 2, 3, 6, 7, 8 and 9. 5 56 1 45 22 1 00 8 23

HENRY H. APLIN, Auditor General